SALUTE

HOLTON, KANSAS Tom & Cindy

Bottle Holton Recorder subscribers for 10 years.

THE HOLTON RECORDER

COMING SOON

Jackson County Fair Results And **Photo Section!**

Volume 150, Issue 62

HOLTON, KANSAS • Monday, Aug. 7, 2017

Serving the Jackson County Community for 150 years

14 Pages



RV proposing 2.247-mill cut

 \blacksquare 2017-18 budget hearing set for Aug. 21

By Ali Holcomb

The Royal Valley Board of Education is proposing a 2.247 mill decrease for the 2017-18 school year.

During a special board meeting on Thursday at the district office in Mayetta, board members present agreed to propose a budget funded by 45.158 mills, which is down from the 47.405 mills used to fund last year's budget. The board budgeted 47.897 mills during the 2015-16 school year.

"Taxpayers are going to see about a two mill decrease this year from the supplemental general fund," said Superintendent Aaric Davis.

The new proposed budget includes levying 20 mills for the general fund, 17.158 mills for the Local Option Budget (LOB) and 8 mills for capital outlay.

Davis said one of the biggest changes to the budget this year is that funds for KPERS (the Kansas Public Employees Retirement System) are no longer flowing through the district's general fund like last year.

The district's supplemental general fund is being reduced by \$100,480, from \$2,287,502 to \$2,187,022.

"We knew this was coming because of the reduction in enrollment," Davis said, noting that the district is down 60 stu-

The proposed budget includes \$1,380,000 in possible expenditures in capital outlay for the school year.

"We're not necessarily going to spend that much, but we'll have the authority to do so," he said.

Continued to Page 14



Many different vehicles made their way around Holton's Town Square and down West Fifth Street as part of the Jacksón County Fair Parade on Wednesday. In the top photo, Steve Robinson drove this horse-drawn hearse owned by Mercer Funeral Home along the parade route. In the photo above, a large John Deere self-propelled sprayer took up most of the road as it paraded through downtown Holton. Photos by Ali Holcomb

Williams trades school psychology for pulpit

Kathy Williams is the new pastor of Holton First United Methodist Church.

Pastor Williams began her appointment here on July 1 and for the past three years, she served as an associate pastor at First United Methodist Church in Lawrence.

A native of Wichita, she's also served at churches in Topeka and Emporia.

Williams served as a school psychologist for 20 years before deciding to pursue ministry full

She has a psychology degree from Kansas State University and a master's degree in school psychology from Emporia State University.

"I've always been active in church, and I feel like God's been calling me for a long time," Williams said. "As a school psychologist, I worked with families who had children that were disabled. In that moment when you're working with families, they are so fragile and they're trying to understand why.

Continued to Page 14

Delinquent tax list included

ient lax List for 2016 is published on pages 8-11 in this edition of *The Holton Recorder* and contains the names of Jackson County property owners with balances past due on real estate taxes due earlier this year. The list will be published in three consecutive Monday editions of The Recorder.

The first half of the taxes were The Jackson County Delin- due last December, and the second half were due in May.

> The total amount of taxes past due in the county is approximately \$265,000, according to Jackson County Treasurer Linda Gerhardt.

Last year, a total of \$281,159 in back taxes were being sought.

Continued to Page 14

Purple Heart Profiles Mzhickteno survived World War II wounds

Editor's note: This is the 64th in a series of stories about past and present Jackson County residents who earned the Purple Heart Medal, which is awarded to military personnel wounded or killed in the line of duty.

The names of those profiled in these stories are among those placed on a special monument for Purple Heart Medal recipients now standing in Holton's Linscott Park.

Before LeRoy Mzhickteno of Mayetta — who preferred to go by the nickname "Mick-— left the Jackson County area to fight in World War II in Europe, he made sure to take a little "Indian tobacco" with him for good luck.

"It gave me courage, you might say," Mzhickteno said in a 2005 video interview for the Veterans History Project. "It's good medicine, even though you can't pinpoint what it does to you. It's not like medicine you take to get well or something like that. It's just security."

By the fall of 1944, the tobacco had run out, or so Mzhickteno said in regard to the wounds he received when shrapnel from an exploding German shell got lodged in his back. But he survived the wounds and would go on to lead a long life back home in northeast Kansas after the war came to an end a year later.

Born Oct. 16, 1918, on the Prairie Band Potawatomi Reservation, the son of William and Ona Jane Seeley Mzhickteno, "Mickey" grew up on the reservation during the years of the Great Depression, getting his early education at Grand Prairie School before graduating from Mayetta High School.

In the spring of 1939, Mzhickteno joined the Kansas National Guard "to get some money," he said, because times were still hard, and even though his service didn't amount to more than "a few bucks a month," every little bit helped. He was a member of the Guard's Company E,

Continued to Page 14

Artist, date and time subject to change. Must be 21 or older to attend.



"There's No Place Like 4-H" according to this float by members of the Ontario Busy Bees 4-H Club. Club members dressed up like characters from "The Wizard Of Oz" as part of their float in the parade Wednesday. More photos from the fair will be featured in an upcoming edition. Photo by Ali Holcomb



TUESDAY'S FORECAST **Mostly Sunny, High 80** See our weather forecast on Page 2.



Must be 21 years of age or older to gamble. Minimum age to play Bingo is 18. Owned by the Prairie Band Potawatomi Nation. Getting Help is Your Best Bet Call the confidential toll-free Problem Gambling Helpline at 1-800-522-4700



WE ALWAYS BRING TO YOU: THE NEWEST GAMES VISIT PRAIRIEBAND.COM FOR UPCOMING SHOWS!

Farming is your livelihood, and it's our business to help protect that.

Farm/Ranch | **Business Insurance Business Succession**





We make it simple to help you select the coverage that's right for you today and provide options for the future

Call today to see how we make insurance simple.

FARM BUREAU FINANCIAL SERVICES

Today's Weather

Tuesday Wednesday



Mostly sunny

Mostly cloudy, High: chance of PM Low:

Thursday







FOR 65 YEARS.

Contact us. We're ready 24/7.

Mostly cloudy, Low: 62 chance of rain Precip: 50%

TRUSTED AROUND THESE PARTS

Small repairs, large installations and everything in between.

PUBLIC AUCTION

Saturday. Aug. 12. 2017 • 10 a.m.

831 N.W. Dorn Lane, Topeka, KS

Directions: Four miles north of U.S. 24 Highway

on Rochester Road, north of Topeka, KS,

in Seaman School District.

Selling Household contents and 3-Bedroom Home.

Home has a rec room in basement with wet bar. Two-car attached

garage on .75 acre corner lot, with a 30- by 40-foot Butler Building

with three-phase power and a set down pit.

Seller: Edgar Tibbs • 785-246-1546

GANNON REAL ESTATE

Vern Gannon, auctioneer

Host an Exchange Student Today!

(for 3, 5 or 10 months)

Make a lifelong

friend from abroad.

Enrich your family with another culture. Now you can host a high school exchange student (girl or

boy) from France, Germany, Scandinavia, Spain, Australia, Japan, Brazil, Italy

or other countries. Single parents, as well as couples

with or without children,

may host. Contact us ASAP

for more information or to

select your student.

Amy at 1-800-736-1760 (Toll Free) host.asse.com or email info@asse.com

///asse ₪

Founded in 1976

ASSE International Student Exchange Program is a Public Benefit, Non-Profit Organization

Prairie Band Potawatomi Nation

General Public Transportation

Monday thru Friday • 8 a.m. to 4:30 p.m.

First Come - First Serve!

Enjoys spending time with her

family and younger siblings. Victoria plays volleyball and is

excited to learn new sports while in America.

Stephanie at 316-734-5048

Serving Jackson County

1-866-727-8187

Giorgio from Italy, 16 yrs.

plays the guitar, and his dream

Monday - Friday

Holton to Topeka

Mayetta to Lawrence

Mayetta to Horton

This project funded in part by the

KDOT Public Transit Program.

80

showers/T-storms Precip: 50%

Partly sunny 62

82 High: Partly sunny Low: 63 Precip: 20%

(785) 266-4870

www.mcelroys.com

court costs. of possession of a depressant,

State of Kansas vs. Katherine L. Carpenter, Topeka, interference with law enforcementfalsely reporting information, intoxicated pedestrian.

State of Kansas vs. Hannah F. Herrero, Topeka, possession of methamphetamine, possession

State of Kansas vs. Dallas S. Lee, Overbrook, possession of methamphetamine, possession of drug paraphernalia.

Sharon, Emporia, domestic bat-

Štate of Kansas vs. Deborah L. Norris-Athon, Berryton, two counts of endangering a child, driving under the influence, driving while license cancelled, suspended or revoked, no proof of insurance.

State of Kansas vs. Jesse A. Hayes, Holton, driving under the influence, unlawful possession of a controlled substance,

State of Kansas vs. Angela M. Neil, Topeka, traffic in contraband in a correctional institution or care and treatment facility, identity theft, possession of methamphetamine, possession of drug paraphernalia.

State of Kansas vs. Jerry R. Smith, Whiting, criminal tres-

Borders, Denison, domestic bat-

State of Kansas vs. Rafael A. Gaona, Holton, aggravated failure to appear.

D. Carter, Wichita, possession of marijuana, possession of drug paraphernalia.

State of Kansas vs. Myles E. Garner, Wichita, possession of marijuana, possession of drug paraphernalia, driving while license cancelled, suspended or

Civil

Planet Home Lending L.L.C. vs. Nathan D. Taylor, John Doe, Jane Doe and related estates, sought judgment of \$146,326.87 plus interest, court costs and foreclosure of mortgage; dismissed.

Filed Discover Bank vs. Nita C.

Limited Civil Dispositions

Michael P. Rack, D.D.S., P.A. vs. Sally Merrill, sought judg-



"Clover Power" was the theme of the parade float for the Delia Early Birds 4-H Club at the 2017 Jackson County Fair Parade. Photo by Ali Holcomb

DISTRICT COURT NEWS

Note: The following reports from the Jackson County District Court have been filed in recent days at the Courthouse.

Criminal Dispositions

State of Kansas vs. Galen D. Potts, Kansas City, Mo., possession of methamphetamine, possession of drug paraphernalia; sentenced to nine months imprisonment and assessed court

State of Kansas vs. Penny J. Brockman, Holton, possession of marijuana; sentenced to six months in jail, suspended; placed on 12 months probation and assessed court costs.

State of Kansas vs. Mavric J. Dalsing, Topeka, attempted sexual battery; sentenced to six months in jail and assessed

State of Kansas vs. Derrick M. Hainline, Holton, two counts possession of drug parapherna-lia; sentenced to 24 months in jail, suspended; placed on 12 months probation and assessed court costs.

Filed

of drug paraphernalia.

State of Kansas vs. Shelly D.

possession of drug parapherna-

State of Kansas vs. Harlee E.

State of Kansas vs. Aquarius

revoked, speeding.

Dispositions

Workman, seeking judgment of \$3,220.04 plus interest and court costs.

ment of \$723.60 plus interest and court costs; granted.

David K. Hug vs. Steven Albright, sought judgment of \$12,000 plus interest and court costs; granted judgment of \$4,000 plus interest and court

Michael P. Rack, D.D.S., P.A. vs. Alexis Franks and Joseph Franks, sought judgment of \$1,348 plus interest and court costs; granted.

Capital One Bank (USA) N.A. vs. David W. Schnacker, sought judgment of \$6,763.64 plus interest and court costs; dismissed.

Credit Acceptance Corporation vs. Andrea Mattice, sought judgment of \$3,777.96 plus interest and court costs; granted.

Stormont-Vail HealthCare Inc. vs. Ronald E. Childs, seeking judgment of \$1,092 plus interest and court costs.

Rural Health Resources of Jackson County vs. Erika D. Acheson and John R. Acheson, seeking judgment of \$264.48 plus interest and court costs.

Rural Health Resources of Jackson County vs. Charles S. Albee and Julie A. Albee, seeking judgment of \$649.81 plus interest and court costs.

Rural Health Resources of Jackson County vs. Melody L. Boltz and Daniel Boltz, seeking judgment of \$903.17 plus interest and court costs. Rural Health Resources of

Jackson County vs. Penny Brockman and Scott Brockman, seeking judgment of \$1,853.75 plus interest and court costs. Rural Health Resources of

Jackson County vs. Cody Carr, seeking judgment of \$367.12 plus interest and court costs. Rural Health Resources of

Jackson County vs. Marquez Collins, seeking judgment of \$1,856.62 plus interest and court costs.

Rural Health Resources of Jackson County vs. Donna Connell, seeking judgment of \$757 plus interest and court costs.

Rural Health Resources of Jackson County vs. Mikayla Copeland, seeking judgment of \$800.25 plus interest and court

Rural Health Resources of Jackson County vs. Alexis N. Davidson Franks, seeking judgment of \$612.29 plus interest and court costs.

Rural Health Resources of

Jackson County vs. Ashley D. Sowers and Tony Sowers, seeking judgment of \$264.80 plus interest and court costs.

Rural Health Resources of Jackson County vs. Phillip G. Flewelling and Misty D. Flewelling, seeking judgment of \$1,352.41 plus interest and court costs.

Rural Health Resources of Jackson County vs. Amanda Haws, seeking judgment of \$860.72 plus interest and court costs.

Rural Health Resources of Jackson County vs. Jason Jurgensen, seeking judgment of \$417.05 plus interest and court Rural Health Resources of

Jackson County vs. Paula Keating and David Keating, seeking judgment of \$4,068.45 plus interest and court costs. Rural Health Resources of

Jackson County vs. Jacob A. Kent, seeking judgment of \$228.16 plus interest and court costs. Rural Health Resources

of Jackson County vs. Garin

Lamme, seeking judgment of \$234.45 plus interest and court Midland Funding L.L.C. vs. Casandra Harder, seeking judg-

ment of \$1,822.52 plus interest and court costs. Valley Falls L.L.C. vs. Suzanne Freeland, seeking judgment of \$531.05 plus interest

and court costs. Rural Health Resources of Jackson County vs. Jessie D. Lynch, seeking judgment of \$496.23 plus interest and court

costs. Rural Health Resources of Jackson County vs. Harley E. Madere, seeking judgment of \$1,419.26 plus interest and

court costs. Rural Health Resources of Jackson County vs. Kristen McBee, seeking judgment of

\$884.62 plus interest and court Rural Health Resources of Jackson County vs. Joseph W.

Milton, seeking judgment of \$2,397 plus interest and court Veterinary Associates Inc., doing business as Burlingame Road Animal Hospital vs. Bran-

don Woods, seeking judgment of \$174.65 plus interest and court costs. Rural Health Resources of

Jackson County vs. Zacherey

Rollins-Johnson, seeking judgment of \$3,855.65 plus interest and court costs.

Rural Health Resources of Jackson County vs. Jennifer Simmons, seeking judgment of \$175.96 plus interest and court

Rural Health Resources of Jackson County vs. Trevor J. Smith Sr. and Lisa Smith, seeking judgment of \$534.06 plus interest and court costs.

Rural Health Resources of Jackson County vs. Dana Stanbery and Scotty Stanbery, seeking judgment of \$1,128.25 plus interest and court costs.

Rural Health Resources of Jackson County vs. Monica Tinoco, seeking judgment of \$644.74 plus interest and court Rural Health Resources of

Vessar, seeking judgment of \$600 plus interest and court Rural Health Resources of Jackson County vs. John W.

Jackson County vs. Scott A.

Wallisch and Heather Wallisch, seeking judgment of \$632.07 plus interest and court costs. Rural Health Resources of

Jackson County vs. Danial Warren and Audrey Mangels, seeking judgment of \$272.83 plus interest and court costs. Rural Health Resources of Jackson County vs. Michael D.

Wingender and Jennifer Wing-

ender, seeking judgment of \$591.73 plus interest and court costs. World's Foremost Bank vs. April M. Todack, seeking judg-

ment of \$2,407.53 plus interest and court costs. Portfolio Recovery Associates L.L.C. vs. Chrystal Baum,

seeking judgment of \$602.27 plus interest and court costs. Portfolio Recovery Associates L.L.C. vs. Matthew D.

Schumann, seeking judgment of

\$985.18 plus interest and court Portfolio Recovery Associates L.L.C. vs. Amy Lutz, seeking judgment of \$631.34 plus

interest and court costs. Portfolio Recovery Associates L.L.C. vs. Carl A. Lanum, seeking judgment of \$2,318.42 plus interest and court costs.

Continued to Page 3

SUBSCRIBE TO THE RECORDER!



5 Years Ago

Week of Aug. 6-12, 2012

Two new pastors have been appointed to Evangel United Methodist Church of Holton, it has been announced. Dennis Paschke began serving as the church's head pastor at the beginning of July, and as of Aug. 1, Hector Sanchez is the church's new associate pastor, as well as the head pastor of Nueva Vida, the church's Spanish-speaking congregation.

Longtime Jackson County residents and volunteers Virginia Albright and Doris Foster were celebrated during this year's Jackson County Fair for their years of 4-H leadership and promotion for being named grand marshals of this year's fair parade.

The second-annual Jackson County Gypsies 4-H club's "Barnyard Bingo" fund-raiser during the Jackson County Fair parade was a resounding success, club members reported. The 4-H Gypsies sold about 100 pieces of chalk. The streets around Holton's Town Square and Fifth Street from the Square to the Fair Building were covered in chalk drawings. Jerry and JoAnn Nelson and family were the only winners this year, taking home \$50 after one of the Gypsies' horses left a mark on the family's chalk square on Fifth Street near Dakota Av-

The sweet sound of jazz music will fill the air in Holton on Saturday, Sept. 15, as Holton Main Street presents "Jazz on the Square." The event will feature Grammy-winning jazz trumpeter Jim Seeley, a Holton native. According to Holton Main Street director Bob Carlson, "This event will be unlike anything we've ever done in this town before."

The town of Denison is getting ready to celebrate its 125th birthday, it has been announced. Planning for the celebration, which will take place on Sept. 8, began in October 2011.

10 Years Ago

Week of Aug. 6-12, 2007 After spending the past three years living in Shawnee, Wichita and Kansas City, Josh and Sarrah Moulin say they are ready to settle down in Holton and work at a community hospital. Sarrah began working at Holton Community Hospital at the end of May as a physical therapist, and Josh recently finished his preceptorship at HCH and will begin working full time after he receives his temporary license.

Dixie Wege of Hoyt was the winner of the 777 Truck Giveaway promotion held on July 7 at Prairie Band Casino.

The Holton Recorder's old printing press was moved out, and a newer one (a Web Leader) was moved in, it has been announced. Following extensive setup and electrical work for the press, training on how to make the press run will be required. The paper will continue to be printed out of town for another week or two.

15 Years Ago

Week of Aug. 6-12, 2002 Jackson County native Lynn Jenkins received overwhelming support as the Republican candidate for the state treasurer post, receiving 1,226 votes from Jackson County Republicans (and winning the state elec-

A trooper from the Kansas Highway Patrol explained the purpose of the agency's helicopter during a day camp hosted by the Jackson County Sheriff's Department. About 100 youngsters attended the day camp, many more than organizers had anticipated. During the two days, the youth learned about the workings of the sheriff's department, Kansas Highway Patrol, ambulance service and Kansas Fish and Game.

Jackson Heights' multi-sport talent Matt Hundley broke the school and Delaware Valley League high jump records, as well as earning all-state honors in both football and basketball. After getting some interest from the KU football program, Hund-

ley signed at Baker. A small tomato from the garden at Kenny Bickford's place west of Holton resembled a baby chick or duck. The similarity was noticeable when the tomato was displayed beside a little toy duck in a photo published in The Holton Recorder.

25 Years Ago

Week of Aug. 6-12, 1992 Kathy Mick of Holton was elected to the position of county clerk after the primary election on Tuesday, Aug. 4, it was reported. Mick was victorious over first-term incumbent Karen Parrett of Denison.

Within three weeks, lights that are on order should arrive in Holton and be installed on the city's two volleyball courts at Rafter's Park, according to local attorney Mike Ireland. Ireland and a group of local businessmen combined to ensure that area youths will have a socially acceptable means of entertainment during the evening hours in Holton.

The Rev. Stephen Cappleman of Holton, pastor of the Lakeview Faith Chapel, will leave for a missions trip to the former Soviet Union later this month, it has been announced. The church, located along U.S. Highway 75 in Holton, was organized in 1983 and constructed almost entirely by members of the congregation. Cappleman's trip was part of a tour dubbed "To Russia With Love," a nondenominational effort to deliver not only a basic message of salvation, but also Bibles.

Holton senior lineman Michael Sawyer set four new records and was just two pounds away from setting a fifth at the recent 1992 Holton Lift-A-Thon. Sawyer's new marks in the bench press (350 pounds), incline press (315) and dead lift (526) helped him amass a totalpound score of 1,945. His 760pound squad was just one pound less than Mike Uhl's new record in that event. Uhl finished second overall, while Chris Gross and Heath Williams finished third and fourth, respectively.

50 Years Ago

Week of Aug. 6-12, 1967 Ruth Armstrong of Circleville was the winner of the grand prize, a three-piece bedroom suite, given at the Brown Shop as a feature of the store's closing out sale. Second prize, a sevenpiece dinette set, was won by Inez Segrist of Holton.

Participating in the NDEA Institute of Economics at Kansas State University in Manhattan is Jim F. Boss of Holton. Boss teaches at Holton High School.

In announcing the completion of the modernization of its bank and drive-in facilities, Denison State Bank in Holton will hold an open house on Saturday, Aug. 12. Gifts will also be available for each family present.

A photo published in The Holton Recorder shows a receipt from John Arnold for his subscription to the newspaper in 1885. The signature on the receipt was that of M.M. Beck, founder of The Recorder and John Arnold is the great-greatgrandfather of Mary Arnold, a Recorder employee. The receipt was in the possession of Kathryn Arnold.

Prepared by Kenra Moppin

Continued frm Page 2

Traffic

Charles W. Collins, Holton, no seat belt, \$30.

Joseph Cummings II, Perry, driving under the influence, found guilty.

Tracey L. Curtis, address not listed, no seat belt, \$10.

Charles W. Dillon, Topeka, driving under the influence, transporting an open container, found guilty.

Cruz S. Larios, Holton, driving under the influence, transporting an open container, oprating a motor vehicle without liability insurance, found guilty. James D. Nelson, Denison,

operating a motor vehicle without a valid license, \$208. James D. Nelson, Denison, operating a car without a required ignition interelock de-

vice, \$228. Jessie L. Priest, Hoyt, license to be carried and exhibited upon

demand, \$158. Raneka S. Robinson, Topeka, driving while license cancelled/ suspended/revoked, \$509.

Selvin A. Santos-Gomez, address not listed, operating a motor vehicle without a valid license, \$158.

Trae S. Terrel, Mayetta, purchase/consumption of alcoholic liquor/cereal malt beverage by a minor, \$308.

Trenton S. Terrel, Mayetta, purchase/consumption of alcoholic liquor/cereal malt beverage by a minor, \$308.

Gail A. Tilghman, address not listed, speeding, \$183.

Martha L. Villareal, Rio Grande City, Texas, speeding,

Domestic Filed

State of Kansas, Department for Children and Families and Noah L. Sperline, a minor child by and through Elaina M. Powell, mother and natural guardian, and Elaina M. Powell vs. Jordan L. Sperline, seeking determination of paternity plus support judgment.

State of Kansas, Department for Children and Families vs. Verle A. Creek II, seeking support judgment.

State of Kansas, Department for Children and Families vs.

WENGER FAMILY REUNION

Descendants of the Gottlieb Wenger and John Wenger families will meet on Sunday, Aug. 20, 2017 at the Fisher Community Center at 201 East Iowa St., Hiawatha, KS. A potluck dinner will begin at Noon.

WILSON'S DIRECT MOTORS & TIRES

Just west of Holton on Hwy. 16 (785) 364-1915

www.dougrichert.com * www.dougrichert.com

* www.dougrichert.com

www.dougrichert.com

www.dougrichert.com

www.dougrichert.com

Morgan A. Hemelrick, seeking support judgment.


State of Kansas, Department for Children and Families and Aaren A. Johnson, a minor child by and through Samantha A. Johnson, mother and natural guardian, and Samantha A. Johnson vs. Kevin A. Alfrey, seeking determination of paternity plus support judgment.

State of Kansas, Department for Children and Families and Angelina R. Robinson, a minor child by and through Latrese P. Robinson, mother and natural guardian, and Latrese P. Robinson vs. Jahred A. Robinson-Hobbs, seeking support judg-

State of Kansas, Department for Children and Families and Zoeyanne M. Dodge, a minor child by and through Samantha A. Johnson, mother and natural guardian, and Samantha A. Johnson vs. Frederic L. White, seeking determination of paternity plus support judgment.



Abri Alley of the Lucky Stars 4-H Club, shown above, received intermediate grand champion honors in the sketching, drawing and painting competition. Photo by Brian Sanders









www.dougrichert.com * www.dougrichert.com * www.dougrichert.com *

2008 BUICK LUCERNE CXL \$10,479

plus tax and administrative fee. Heated and Cooled Leather Seats, Remote Start, Memory Seats

stock #7045A



2011 BUICK REGAL CXL \$10,995

plus tax and administrative fee. Sunroof, Heated Leather Seats, Alloy Wheels, Bluetooth



2008 CHEVY EQUINOX LT

\$4,479

plus tax and administrative fee.

Alloy Wheels, Power Driver Seat,

Remote Start, Cruise Control

stock #6998A

plus tax and administrative fee.

Power Seat, Alloy Wheels, Rear

ichert.com

Camera, Bluetooth

stock #7055A

2017 CHEVY CRUZE LT \$15.995

plus tax and administrative fee. Heated Cloth Seats, Alloy Wheels, Bluetooth, Apple Carplay stock #7095A

Sales: 8:30 a.m.-6 p.m. Monday-Saturday Service: 8 a.m.-5 p.m. Monday-Friday Service (Oil Changes): 8 a.m.-Noon Saturday

306 New York Ave., Holton • 785-364-3156

Visit us at www.dougrichert.com



www.dougrichert.com * www.dougrichert.com * www.dougrichert.com

OPINION

GUEST COMMENTARY

A former Congressman's advice on conversing with elected officials

Do ordinary citizens still have a voice in Washington and in their state capitals? Despite the cynicism of these times, my answer is, yes, we do... But we have to exercise it.

I don't just mean going to a town hall meeting and yelling,

or shooting off a letter or e-mail.

I mean making an appointment to sit down with y o u r repre-

sentative - in

his or her office, at a cafe in the district, or wherever else you can meet — and holding a real conversation.

We don't do this often enough in our country, perhaps because most people think it's impossible to arrange. It's not, although it might take patience to get an appointment with a busy representative. And to my mind, it's the most effective way for citizens to communicate with their representatives.

This is important because the heart of a representative democracy does not lie in its electorate, or even its elected officials. It rests in the communication between them, in the give and take that allows each to understand the other.

Over my years in office, I noticed a few things about how to make this conversation more fruitful and effective, and, for what it's worth, I pass them

My guess is that in almost all cases, the representative will be gracious, attentive and welcoming; he or she will see the meeting as a chance to reach out and perhaps win a constituent's support. What makes the difference in these meetings is the manner in which the voter approaches

So my first comment is that you want to keep the discussion respectful and polite. Incivility and confrontation are counterproductive.

If you want to have an impact, do not be argumentative or confrontational. Explain how the issues affect you personally and make it clear that you're seeking to establish ongoing communication, not just a 'one and done' meeting.

If your representative comes to respect you because of your approach and your knowledge, that's an important step forward in expanding your influence.

Because don't forget that the reverse can also be true: You'll make it easy to ignore you by behaving ungraciously.

This next part may seem daunting, but it shouldn't be: Do your homework.

It goes without saying that you should identify yourself and whoever else is with you, let your representative know whom you're representing don't exaggerate your numbers and above all, make it very clear what you want him or her to do or not to do.

And you'll be far more effective if you're well-informed about the core facts on the issues and about the person you're speaking to: his or her party, length of service, committees, interests, views, ratings and priorities.

Understand that legislators deal with many challenging relationships: voters, donors, constituents, interest groups, party officials, congressional or legislative leadership, governors and presidents, and an array of

So, listen carefully and ask a lot of questions, and get clarity about where your representative stands on your issues and why. Test his or her knowledge of the issues, and the depth of commitment to the views he or she takes.

Be firm in insisting on direct answers, but don't be adamant or unreasonable. If you want to, record the session, but be sure to advise the representative you are doing so.

In short, having a productive conversation with elected representatives comes down to being informed, remaining courteous, being curious and open to dialogue yourself, and stating your views and understanding of the issues as clearly as possible.

If you engage in this fashion with your representatives on a regular basis, I think you'll have reason to be satisfied that you're stepping up to your responsibilities and raising your effectiveness as a citizen.

And if conversations of this quality are multiplied across the country, it really will improve the quality of our representative democracy and contribute to the direction and success of

our country. Note: Lee Hamilton is a senior advisor for the Indiana Univer sity Center on Representative Government; a distinguished scholar, IU School of Global and International Studies; and a professor of practice, IU School of Public and Environmental Äffairs. He was a member of the U.S. House of Representatives for 34 years.



"No, your flood insurance doesn't pay if you're flooded with junk mail and catalogs."

THE HOLTON RECORDER

Serving the Jackson County community for 150 years

ESTABLISHED 1867

Published semi-weekly at 109 West Fourth Street, Holton, Jackson County, Kansas 66436. Periodical postage paid at Holton (Kan.) Post Office. phone: (785) 364-3141; toll free: (888) 364-3141; fax: (785) 364-3422; e-mail: holtonrecorder@giantcomm.net

Postmaster: Send address changes to the Holton Recorder, P.O. Box 311, 109 West Fourth Street, Holton, Kansas 66436. USPS 247-840

Subscription rates: One year in Jackson County \$44 (42¢ per issue); elsewhere in Kansas \$51.50 (50¢ per issue). Out-of-state, \$58 (56¢ per issue). Prices include tax. Single copy, \$1. Subscriptions may be transferred but not refunded. For information about online only subscriptions, go to holtonrecorder.net.

Even when it upsets and overwhelms us, truth above all.

Silver Haired Legislature report is given

By Anna Wilhelm, Holton Silver Haired Legislature Jackson County representative

The executive board of the Kansas Silver Haired Legislature held its mid-summer issues meeting on Wednesday, July 26, in Salina.

The executive board is composed of the SHL chairperson from each of the 11 PSA (planning service area) districts across the state of Kansas, plus the officers of the overall membership of the organization.

These include the speaker, speaker pro tem, and the floor

Jay Rowh, Mitchell County SHL representative, who is the president of the executive board, chaired the meeting.

PSA-9 includes the counties of Jackson, Washington, Marshall, Nemaha, Brown, Doniphan and

In the spring and early summer, the SHL members within to decide what issues are important to senior citizens in their district.

These issues are then brought to the state issues meeting, where they are discussed, debated and whittled down to a select few.

The resulting finalists will subsequently be presented to the entire SHL membership for its consideration at the annual conference in Topeka on Oct. 3-5.

A total of 28 local issues were initially brought to the executive board.

From this list, a total of eight issues were selected to be presented to the full membership in

Some of these issues will be forwarded as actual bills, while the remainder will be in the form of resolutions.

Four of these measures were carryovers from last year: support for Medicaid expansion; continued support for the

each of the PSA districts meet KDOT rural transportation program; support for the State of Kansas to fully fund KPERS as the law stipulates, and to not use KPERS funds as a "bank" for the state general fund; and urging the Kansas State Legislature to fund a Cost Of Living Allowance (COLA) for current KPERS recipients.

> The four new bills and resolutions include: support for the Legislature to pass property tax relief for qualifying, low income senior citizens; repeal of the 2016 property tax lid bill which is creating difficulties for our county and city governments; an expansion of the "grandparents' rights" bill, making sure the concerns of the grandparents are considered in child custody cases; and a tightening of the current "uninsured motorists" law, thereby giving better protection to the general public when involved in an accident with someone not having vehicle liability insurance.

The next step in this process is for the entire SHL membership to discuss and debate these bills and resolutions in committee work at the annual session of the full Silver Haired Legislature this coming October in

Those measures successfully passed out of committee will then face deliberation by the full SHL body, and if subsequently approved, will then be forwarded on to the Kansas Legislature for consideration with SHL sup-

The Silver Haired Legislators represent the more than 500,000 Kansas seniors over the age of 60, most of whom vote in local, state and national elections.

The SHL is just one of the ways their collective voice can

Contact me with your concerns at 785-364-4991.

GARDENER'S COLUMN: Lessons learned from garden

By Sandra M. Siebert

"What's that, parsley?" That was the question posed to

me from a visitor to my garden. "Celery," I said, bending down to break off a skinny, dark green rib.

I warned her that the flavor is far more potent than that of the celery found in the grocery

She bit into the stalk... crunch, crunch.

"This is how I remember celery tasting when I was growing up," she said, delighted. I think she said that her grandparents had grown celery.

I remember eating lots of celery growing up, too, but it came from the store.

My mom and no one I knew grew celery. However, our family's garden provided much in the way of vegetables.

At one time, it was a necessity for feeding five children. But it also provided more than nour-

I carry memories.

I remember sitting in the garden with my siblings and eating peas fresh from the shell. They were sweet and we enjoyed the novelty of eating in the garden.

We must have eaten lots of them, or else my mom didn't plant all that many, because I don't remember shelling peas for dinner often.

My mom didn't seem to care that we ate all the peas before they made it to the table, though. In fact, she would remark that at least we were eating vegetables, and it was less work for her since she didn't have to shell them.

I still eat just-picked peas while in the garden, although they are snap peas and I don't need to shell them.

I remember plodding through soft, freshly turned soil and lifting earthy smelling potatoes that I dropped into buckets.

That wasn't as enjoyable as eating peas fresh off the vine, but I don't remember hating the chore.

I do remember hating it when my mom handed me the hoe and sent me to the garden, though. Now I can't wait to get out to the garden and weed.

After the buckets were filled with potatoes, we took them down to the root cellar where the shelves held jars of homegrown green beans and homemade wild plum jelly (the only jelly I remember my mom ever making).

I also remember going to the root cellar to gather potatoes that were shriveled and sprouting after several months in storage. I hated cutting up the rubbery things, although they tasted just fine once cooked.

I remember summer afternoons pulling husks off ears of sweet corn and digging corn earworms out from among the kernels (eww). We loved corn on the cob drenched in butter and heavily salted.

I remember biting into green apples from the trees in our backyard. We had four apple trees, a couple of Jonathans, a Delicious and a Winesap.

One of the Jonathans was a particularly good climbing tree, with low, thick branches that

emerged at a perfect angle. It was easy to climb and a great place to lounge. I spent many hours daydreaming in that tree.

No particular cultivation tips were handed down to me in those days of my youth. You just stuck seeds in the ground and they grew, so did the weeds, so you had to hoe out or pull

Not that our garden was ever weed free. I remember pulling large leaves much like a downy elephant's ear off of some tall plant in the garden.

I now know it is a weed called velvet leaf. We were kids. We didn't know better. We liked playing with the large, soft

So what did I learn about gardening during my early years? I learned that you put seeds in the ground and they grow. It's

That's the important lesson --I can do it. Given some soil and seeds I can grow food. That's all I needed to learn. So when I had my own a bit of ground to cultivate, I didn't hesitate; I made

Having a garden while growing up made it familiar, common, something everyone did.

Raising gardens goes back generations in my family. My grandparents had gardens. My great-grandparents grew food. It's what everybody did. So I continue the tradition. In some ways, my garden keeps me in touch with my ancestors.

Will that tradition end with me? My son is not an avid gardener, but having grown up watching me stick seeds in the ground he seems to have inherited the "I can grow food" mentality. He has been known to fearlessly stick seeds and plants in the ground.

What are his memories of my gardens, though, simply avoiding the weeding that I'd asked him to do? I also wonder what garden

memories my grandchildren will call to mind in 10, 20, 30

Picking and eating berries on our farm, most certainly. So far they haven't taken much interest in any of the vegetables I grow. They're more interested in

playing capture the flag and running through the cedar trees. But there's time yet. I just have to get them out here when the snap peas are in production. There's something about peas in the garden that builds memories. They're probably more likely

to be affected by their parents' gardens than by mine. I'm trying to help my step daughter in her gardening efforts, offering my extra tomato plants and occasional advice. So her children will have more memories of her efforts than mine.

But when that spark ignites in any of the grandkids at some future date, I'll be there to support the knowledge that yes, they can grow food. You just stick seeds in the ground and they grow. It's simple.

Note: Sandra M. Siebert writes a regular gardening column for The Recorder and is a former long time employee of the newspaper.

LETTER: Jackson County Rodeo was enjoyed

Dear editor,

I had the opportunity to attend the Jackson County rodeo on Friday night, July 29.

It was truly the climax of a lot of planning and hard work by those in charge!

I was very impressed with the opening prayer and the parading of the American flag and the singing of the national anthem.

In the opening prayer, the announcer gave thanks for all those who have served in the military and for those who now serve. He said that

online, digital edition.

we live in a free country and can pray in public. He asked for protection for all those participating and for the animals, also, all in the name of Jesus Christ.

I truly believe we were witnesses to the power of prayer in the calf roping event. One cowboy came out to catch his calf. I am not for sure if he leaned too far forward in the saddle, and possibly the horse bucked or stumbled. The cowboy went flying through the air and could have been hurt very badly.

After a crash landing and such a great job. laying there for a short time, he got up and walked out of the arena. Now that, my friends, is the power of prayer.

It was truly a night of wonderful entertainment.

I enjoyed the featured entertainer, Brian Bausch, and his beautiful black stallion. The involving of so many children in different events was good.

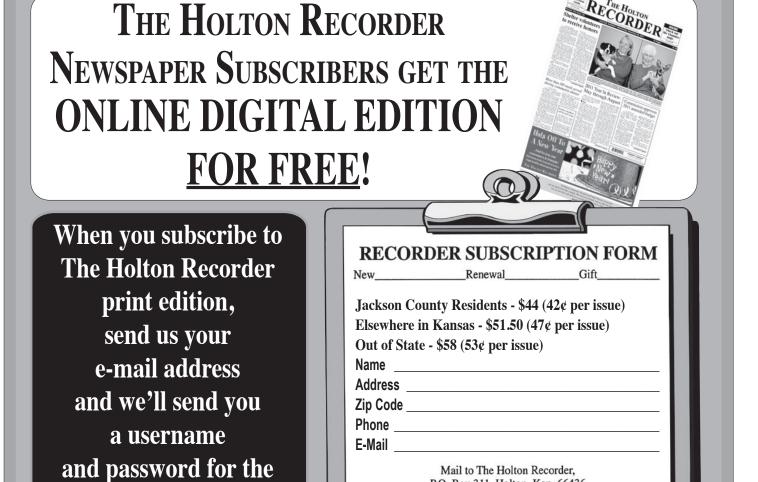
The twin sisters in the steer riding were as good as you will find anywhere. All did

P.O. Box 311, Holton, Kan. 66436

Thank You

For years, the Midwest was known as the Bible Belt of the United States. In more recent years, the politicians in Washington, D.C. refer to us as Christians and "flyover country." I am so glad Christianity is alive and well in Jackson County, Kansas. Thanks again for a job well

> Floyd Oswald Muscotah



FENCELINE

Corn silage is "king of the roughages"

By Jody Holthaus Meadowlark Extension District Agent

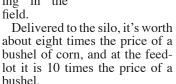
Livestock & Natural Resources It's one of those calls you don't want to get: "How much is droughty corn worth for silage?'

Unfortunately, the spotty rains have meant crop failure for some and

for others. The old rule of thumb that corn forage is six to six and a half times the price of a bushel of corn standing in the

cheap

feed



So if corn is \$3.15 a bushel, the corn silage would cost you \$18.90 a ton, assuming 35 percent moisture.

So then it gets tricky. "Well the corn is only four feet tall with no ears." It gets down to a negotiation. If it's half as tall as you would expect it, then offer half the price. I apologize that the math isn't fancy, but after all, it's what you can agree upon.

I always enjoyed when it was time to make silage, unless I was stuck on kitchen duty to feed the help!

Harvesting corn as silage furnishes 50 to 60 percent more nutrients per acre for beef cattle than harvesting the grain alone, an important consideration for a cattle feeding enterprise that is tied closely to the farm feed supply.

Corn silage is often called the "king of roughages" for beef rations that produce one and a quarter to two pounds daily growth gain.

Corn silage is a safe feed. It works well for starting cattle on feed. Cattle are easily changed from corn silage to a high-grain finishing ration. Corn silage is often used to furnish minimum roughage levels in high-grain finishing rations.

Harvest the corn plant at a stage of maturity that produces silage with 30 to 40 percent dry matter. Corn should be harvested for silage after the grain is well dented but before the leaves turn brown and dry.

There is no advantage for corn silage with more than 35 percent dry matter with respect to the nutrients produced per acre, digestibility of the silage or in the dry matter consumed daily by beef cattle.

The maximum percentage of grain in the silage is reached at a stage of maturity that corresponds to 35 percent dry matter silage. Further increases in dry matter of the silage are due to moisture lost from the corn plant as it matures.

The ideal moisture level depends somewhat on the type of silo used. Nutrients are lost in the drainage from a silo. Little seepage will occur from horizontal silos or small tower silos when dry matter levels range from 30 to 35 percent. There may be some seepage even when 35 percent dry matter silage is stored in large tower si-

los (30 feet by 70 feet). Water should be added to forage with more than 50 percent dry matter to prevent the formation of tobacco-brown silage. Cut corn silage half an inch to three-quarters of an inch long, irrespective of maturity and moisture level.

Corn silages vary in their nutrient content. One of the biggest variables is the percent moisture in corn silage.

OBITUARIES

Bell

Vernon Bell, 65, Holton, died Wednesday, Aug. 2, 2017, at his

He was born Dec. 17, 1951, at Boonesville, Mo., the son of Lloyd Vernon Bell Sr. and Treva Coble Bell.

Mr. Bell was a heavy equipment operator for 28 years. He had worked for Ideker Construction in the Kansas City area, Bernritter Construction at Havensville and Hamm Quarries and Construction.

Survivors include four daughters, Felicia "Febie" Hale, Holton, Brandi Bell, Topeka, Jessica Bell, Greenville, S.C., and Becky Bell, in Florida; a brother, Raymond Bell and wife Carolyn, Holton; four grandchildren; and a great-granddaughter. He was preceded in death by his parents.

Per Mr. Bell's wishes, cremation is planned and no services are scheduled. Chapel Oaks Funeral Home is assisting the family.

Holton Recorder 8/7/17

CHECK OUT TODAY'S **Recorder Classifieds**

Something For Everyone!

Wharton Donna Lou League Tolliver Wharton passed away July 7, 2017, surrounded by loved ones

in Georgetown, Texas. Donna grew up in Wetmore and was a graduate of WHS in

She was the daughter of Lewis and Vera (Levick) League, the granddaughter of Daniel and Ethel (Porter) League, greatgranddaughter of David and Mary League (David was a decorated veteran of the Civil War), all of the Wetmore area. Maternal side: grandparents John and Mary H. (Peckham) Levick.

Donna leaves her children, Roxanne Tolliver Hixson, Claudia Tolliver Wilder and Robert Tolliver, and many adoring grandchildren; two sisters, Jean League DeForest and Jewel League (Dill) Heaton; nieces, Leigh Ann Dill, Kathryn De-Forest and Linda DeForest; and nephew, Larry DeForest.

Donna was a loving, delightful and beautiful lady with a great sense of self and was a strong, supportive influence in all of our lives. Oh! how we miss her!

Our hearts are sad, but knowing God is comforting her now, we rejoice and sing her praises among us.

Her final resting place will be beside her late husband, Dr. L.H. Wharton, at Central Texas State Veterans Cemetery in Killeen, Texas. A celebration of Donna's life is planned for later

Holton Recorder 8/7/17 ▲

Summer splash Saturday, Aug. 12 4 p.m. - 7 p.m. Holton Swimming Pool

Looking forward to:

711 Nebraska, Holton REGULAR ADMISSION FEES APPLY.

DIVING COMPETITIONS · SWIMMING RACES · BELLY FLOP CONTEST HOT DOGS, CHIPS & DRINKS PROVIDED MEDALS AWARDED TO TOP FINISHERS . LOTS OF FUN SUMMER GAMES & ENTERTAINMENT FOR THE WHOLE FAMILY



Come Browse While The Kids Are In School!

We have Sales on Shoes & Wall Art!


CLOSING MONDAY, AUG. 7 Regular Hours:
Mon.-Fri.: 9 am-6 pm
LOSING TUES. @ 5:30 pm

415 New York, Holton, Kan. 364-3321

Flower Bunches Starting at \$1.49

> **Short Sleeve** Shirts 30% OFF

CROSSWORD PUZZLE



CLUES ACROSS

- 1. Belonging to a thing
- 4. Woman (French) 7. "Incredible" TV veterinarian
- 8. Volcanic craters 10. Geological times
- 12. Ghana's capital
- 13. Any small compartment
- 14. Conductance unit 16. Athens, Georgia, rockers
- 17. Plant of the arum family 19. Hawaiian dish
- 20. Pop
- 21. Imparting of information
- 25. Take in solid food
- 26. Dutch banking group (abbr.) 27. Contemptible
- 29. Peak

- 30. Play a role
- 31. Yuck! 32. Diversion
- 39. and groan
- 41. Helps little firms
- 42. Large, edible game fish
- 43. To do so is human
- 44. Supervises interstate commerce
- 45. Basics
- 46. La Cosa Nostra
- 48. Mens' neckwear 49. Buddhist shrine
- 50. Midway between north and northeast
- 51. Wood 52. Hair product

CLUES DOWN

- 1. Induces vomiting
- Matador 3. A way to travel on skis
- 4. and cheese
- 5. Indicates long vowel
- 6. Made a mistake 8. Chinese chairman
- 9. Indigenous people of the Philippines
- 11. Slender
- 14. Extinct, flightless bird
- 15. Japanese conglomerate
- 19. Rate in each hundred (abbr.) 20. Unit of loudness

24. Computing giant

- 23. 007's creator Fleming
- 18. Of (French)
- 22. Most organized
- 27. American singer Aimee 28. Shock treatment
- 29. Ottoman military commander 31. Urban Transit Authority
- 32. Too much noise 33. Type of blood cell
- 34. Home of football's
- Panthers (abbr.)
- 35. Fortifying ditch 36. Receding
- 37. Christian creed
- 38. Tuft of hanging threads 39 Microelectromechanical systems
- 40. Speak
- 44. Supervises flying
- 47. Inches per minute (abbr.)

THANK YOU The family of Richard Shove would like to say thanks to all for your acts of kindness, prayers and cards. We will miss him. Marlene Shove

Public Notice

& Pastor

Matt Asher

(Published in The Holton Recorder, Holton, Kan., on Monday, Aug. 7, 2017.)

CITY OF HOLTON **PLANNING COMMISSION**

PUBLIC HEARING ON PROPOSED ZONING CHANGE

On August 28, 2017 at 7:00 p.m. at Holton City Hall, 430 Pennsylvania Avenue, the City of Holton Planning Commission will hold a public hearing to consider a request for a Zoning Change.

The requested change is from R-1 "Single Family Dwelling District" to N-O "Neighborhood Office District" for property located at 713 W Seventh Street in Holton, Kansas. More specifically described as follows:

LOT 84 & N/2 LOT 82 NE-BRASKA AVE & ADJ ½ VAC ALLEY SECTION 04 TOWN-SHIP 07 RANGE 15E in the City of Holton, Kansas.

A copy of this notice has been mailed to all owners on record of lands located within 200 feet of the above described property. Any interested parties are invited to attend this public hearing.

Code Enforcement Officer L62t1

Jeff Draper

THE HOLTON RECORDER Classifieds 785) 364-3141

AREA CHURCH DIRECTORY

Please report any changes in service or personnel to the Recorder at 364-3141. Thank You.

Bethany Baptist Church 821 New York • 364-4533 Pastor Ron Sellens Youth Minister David Noland Sunday: 9:30 a.m. Sunday school 10:15 a.m. Worship service 1 p.m. Sunday afternoon service Wednesday: 7:15 p.m. Prayer meeting **Bucks Grove UM Church** Pastor: Charlotte Milroy • 234-4243 Sunday: 9 a.m. Church service Christ's Church Southern Heights Clubhouse

Pastor Jon Hanna Information 364-3468 Sunday: 8:30 a.m. Fellowship 9 a.m. Worship New Life Church of the Nazarene 100 Topeka, Ave., Holton • 364-3642 Rev. Kevin Kneisley Sunday: 9:30 a.m. Sunday school

10:45 a.m. Worship service Circleville Christian Church 7701 254th Rd., Circleville Brody Bliss, Minister Brandon Winters, Associate Minister Sunday School: 9:15 a.m. Sunday Worship: 8 a.m. Traditional Service 9:15 a.m. Cowboy Church 10:45 a.m. Contemporary Worship Website - circlevillechristian.com

Email - circlevillechristian@yahoo.com Circleville United Methodist Pastor: Charlotte Milroy • 234-4243 Sunday: 10:30 a.m. Worship Service Community of Christ Church 222 New Jersey • Pastor Dean Sharp Sunday 10 a.m. Worship service Delia Presbyterian Church 514 Jackson St. • Rev. Doug Phenix Sunday: 10 a.m. Morning worship Check sign board for other events

Denison Bible Church 300 W. 5th St. • Pastor Tom Fraunfelter Sunday: 10 a.m. Sunday School 11 a.m. Worship 785/935-2464 • 785/422-2953 Denison Reformed Presbyterian Rev. J. Edward Hindman • 935-2348 Sunday: 10 a.m. Bible class 11 a.m. Worship service Lunch following the service 1:15 p.m. Afternoon Service

Evangel United Methodist Church 227 Pennsylvania Ave. • 364-3834 Sun.: 8:50 a.m. Life Journey (contemporary service) 10 a.m. Sunday school 11 a.m. Traditional worship service Church - office@evangelumc.org Pastor - pastor@evangelumc.org First Baptist Church of Holton 404 Juniper, 364-3423 Sr. Pastor: Tim O'Byrne

Director of Descipleship - Rhett Totten Sunday: 9:15 a.m. Sunday School 10:30 a.m. Worship Services 5:15 & 6 p.m. Youth Groups Wed.: 10 a.m. Bible Study • 6:30 p.m. Choir Friday: 7 a.m. Women's Breakfast 6:45 a.m. Men's Breakfast First Baptist Church of Hoyt Pastor David Burnworth • 986-6446 Wednesday night prayer: 7 p.m. Sunday: 9 a.m. Sunday school 10 a.m. Worship service 7 p.m. Sunday evening worship

First Christian Church 5th and Wisconsin • 364-2545 Dr. Jim McCollough, Pastor Sunday: 9:45 a.m. Sunday School 10:45 a.m. Worship First United Methodist Church Pastor Kathy Williams 1401 W. 4th, Holton • 364-3275 Sunday Schedule: 9:00 a.m. Sunday School

10:15 a.m. Worship firstumc@giantcomm.net Holton Kingdom Hall of Jehovah's Witnesses 12350 214th Rd., Holton • 364-4279 Sunday Public Talk: 10 a.m. • jw.org Hoyt United Methodist Church Rev. Bev McCurdy • (c) 785-220-0711 Sunday School: 9 a.m. • 10 a.m. Worship www.hoytunitedmethodistchurch.com

Immanuel Lutheran Church, Netawaka Pastor Michael Van Velzer 9 a.m. Sunday Worship 10 a.m. Sunday School 10 a.m. Adult Bible Class Lakeview Faith Chapel

Pentecostal Church 3.5 miles south of Holton on U.S. 75 Pastor Steve Cappleman • 364-2416 Sunday: 9:30 a.m. Sunday school 10:15 a.m. Worship service Larkinburg Christian Church Rev. Mark Armstrong

Sunday: 9:30 a.m. Sunday school 10:30 a.m. Church service Mayetta Christian Church Ernest Coleman - Pastor Sunday: Fellowship & Waffles: 8:15 a.m.-8:45 a.m. Sunday school: 8:45 a.m.-9:30 a.m. Prayer Circle: 9:30 a.m.-9:50 a.m. Worship service - 10 a.m.-11:15 a.m.

Wednesday: Bible Study - 6 p.m.-7 p.m.

Mayetta United Methodist Rev. Howard Sudduth Sunday: 9 a.m. Morning worship service and Sunday school Netawaka United Methodist Rev. Youngwan Won Sunday: 8:15 a.m. Worship

Onaga New Hope Lutheran Church, ELCA Rev. Charlene Banes, Pastor Sunday: 9 a.m. Worship 10:15 a.m. SS, Adult Bible Class Bible Study: Tuesday @ 7 p.m. Holy Communion 1st & 3rd Sunday Our Lady of the Snows Church Fr. Marianand Mendem 166 and "I" Road, Mayetta, Kan. •

597-5656

1st, 3rd, & 4th Sunday Mass 8:30 a.m. 2nd Sunday Mass 1 p.m.

Potawatomi Pentecostal Church
4.5 miles west on 134th Rd., Mayetta Rev. Marcia Potts Sunday: 10 a.m. Sunday school 10:45 a.m. Worship service

Potawatomi United Methodist Rev. Howard Sudduth Sunday: 9:50 a.m. Sunday school 10:30 a.m. Worship St. Dominic Catholic Church Pastor: Fr. Marianand Mendem 416 Ohio, Holton, 364-3262 Saturday: 5:30 p.m. Mass Sunday: 10:30 a.m. Mass Confessions 30 minutes before mass www.jacocatholics.org

St. Francis Xavier Catholic Church Pastor: Fr. Marianand Mendem 3rd & James, Mayetta, 966-2690/364-3262

> www.jacocatholics.org St. Thomas Episcopal Church 512 Wisconsin, Holton • Rev. Art Rathbun Services on 2nd & 4th Sunday Sunday Services: 10 a.m.

Sunday Mass: 8 a.m.

Confessions 30 minutes before mass.

785-224-8798 stthomasholton@holtomail.com Soldier Christian Church 834-5750 • Ron Ahlgren, Minister Luke Schreiber: Youth Minister Sunday: Sunday School: 9:30 a.m. Church Services: 10:30 a.m. Jr. & Sr. High Youth Group: 5 p.m.

St. James Catholic Church 306 5th St., Wetmore • Pastor Father Hammes Saturday Mass: 6:30 p.m. Confessions: 30 min. prior to mass Trinity Lutheran Church

401 Cheyenne Pastor Brian Stark 364-2206/364-2029 Sunday School: 9 a.m. • Worship: 10 a.m. Wetmore Bible Church 217 Iowa St., Wetmore

Pastor Gary Heitz • 866-2444 Sunday: 10 a.m. Sunday school (for all ages) 11 a.m. Worship Hour 11:30 a.m. Children's Church 7 p.m. Adult Bible Study Tuesday: 1:30 p.m. Women's Bible Study Wednesday: 7 p.m. Youth Group

(Jr. High & HS Ages) 8 p.m. Bible Study Wetmore United Methodist Pastor Jessie Zimmerman (785) 866-2512 Parsonage • 866-5556 Church

> Sunday: 10 a.m. Worship service Whiting Baptist Church Dan Burns, Pastor Sunday: 9 a.m. Sun. school 10 a.m. Worship service

Whiting United Methodist Rev. Youngwan Won Sunday: 10 a.m. Education • 11 a.m. Worship New Hope Family Church

515 Iowa, Holton Pastor: Sterling Hudgins Wednesday Meal: 6:30 p.m. Wednesday Service: 7:15 p.m.



This Church Directory is sponsored by:

Your needs... Our Passion, Every Day! Our Residents make this house a Home.

410 Juniper Dr., Holton, KS 66436 785-364-5051



ASSISTED LIVING COMMUNITY A CPF Retirement Residence






photo) (Top "Leaders Popping Up In 4-H" was the theme of the parade float for the **Hoyt Livewires 4-**H Club in the 2017 Jackson County Fair Parade. (At Left) Holton City Commissioner Mike Meerpohl (at left) and City Manager Kervin McKparticipated in the fair parade with the city's vintage fire truck.

Photos by Ali Holcomb

HCH board meeting report is provided

The board of directors for date included the following: Holton Community Hospital met July 26 at the hospital.

Board Chair Dick Lake called the meeting to order at 5:40

Members in attendance were Lake, Dan Brenner, Margaret Pagel, Cathleen Reed, Mike Mosier, Dr. Clint Colberg, Alex Gilliland and Bobbi McGrath.

Others in attendance were Carrie Saia (CEO), Bart Kenton and Pam Holaday.

Board member Reed was recognized for her many years of service to Holton Community Hospital.

The board reviewed and approved the June 2017 financial reports. The board also reviewed and discussed quality safety re-

The board continues its discussion of the possible purchase of the medical clinic area where Family Practice Associates is located. HCH leases space in the build-

ing, which adjoins HCH, from Frank and Betsy Gilliand. HCH has an option to pur-

chase the Family Practice Associates wing of the building, it was reported. If HCH purchases the medi-

cal clinic part of the building, then it would become owner of the building along with owners of the Medical Pharmacy and Holton Dental business, also located the building, it was reported.

The monthly management up-

The nominating committee has interviwed two community members for potential board or subcommittee appointments, it

was reported. Potential annual savings have been researched by contracting with Stormont Vail for reference lab services.

As a Critical Access Hospital, HCH is required to have a sponsoring hospital. A sponsoring hospital for HCH has been discussed.

* Carrie Saie (CEO) has met with the new Holton USD 336 Superintendent Bob Davies today and HCH will be offering sports medicine services to the school district again in academic year 2017-2018.

Some recent marketing efforts were shared with the board.

The board was notified of \$3,600 in additional costs for the bulk oxygen storage tank project. It was also reported that HCH is required to have a protective barrier around the tank

* The board was notified that the HCH Auxiliary is donating \$2,500, plus a community member is donating \$500 toward the purchase of a mannequin that can be intubated, which will aid in training staff.

*The board was also notified that physician recruitment efforts continue. The meeting was adjourned at 6:20 p.m.

Holton Community Theatre is accepting

OPEN AUDITIONS



Saturday, **Aug. 12 10 a.m.-Noon Penny's Downtown** Holton

Questions, contact Shannon Wittmer holtoncommunitytheatre@gmail.com

Area Health And Medical Directory

Dentistry

Holton Mental Alex C. Gilliland D.D.S. Samantha C. Rieschick D.D.S

HOLTON MEDICAL CENTER 1100 COLUMBINE DRIVE HOLTON, KS 66436

Phone: 785-364-3038 Fax: 785-364-3037 www.holtondental.org

New Patients Welcome!

Holton Family Dentistry Dentistrý

Benjamin P. Rutherford, DDS Carrie B. Peterson, DDS Michael Myers, DDS

Providing Comprehensive Dental Care for Adults and Children

208 W. 4th St. • Holton 785-364-4636

U-Smile!

Mark L. Underwood, D.D.S. Orthodontics and 1100 Columbine, Holton www.u-smile.com

AWESOME!

ad this size costs just \$8.20 per week in The Holton Recorder!

Family Practice



Clinic: 364-3205 • Fitness Center: 364-5775 Home Health: 1-800-622-6124

• David Allen, MD • Nancy Zidek, MD • Roline Campbell, APRN-BC · Jana Kramer, PA · Heather Myers, APRN

Hours: M-Th: 7 a.m. - 7 p.m. • Fri: 7 a.m. - 6 p.m. • Sat: 8 a.m. - 12 noon

Muddy Creek Family Clinic, LLC Netawaka, KS

Michael Keehn, MD

Board Certified Family Physician

Call 785-933-2000 Hours: Monday - Thursday: 7:30 a.m. - 5 p.m. Friday: 7:30 a.m. - 4 p.m.

Hospice

Jackson County Friends of Hospice Working together with Holton Community Hospital Hospice.

Supportive Care for Hospice patients, their caregivers and families. 785-364-9617

Dentofacial Orthopedics Call: (785) 273-2499

A business directory



Providers:

Nicole Huey, APRN

Home Health

Holton Community Hospital ['] **HOME HEALTH**

AGENCY 1110 Columbine Drive, Holton, KS

Let our expert nurses and therapy professionals assist you.

Phone: (785) 364-9617

WOW!

A business directory ad this size costs just \$4.10 per week in The Holton Recorder!

Family Practice

PRACTICE ASSOCIATES

Joel Hutchins, M.D. Clint Colberg, M.D. Erin Locke, M.D. Diane Newth, APRN Jamie Stuke, APRN Ashley Reinecke, APRN Dallas Dooley, APRN Jill Collins, APRN Josh Moulin, P.A. Bill Kinkade, P.A.

Holton Clinic

110 Columbine Drive • Holton, KS (785) **364-2126**

Mon. - Fri. 7:30 a.m. - 8 p.m. Sat. 8 a.m. - noon

Hoyt Clinic

117 West 3rd • Hoyt, KS (785) **986-6630** M-F 7 a.m. - 4 p.m. - CLOSED WED.

Toll Free 1-866-986-6630 **Wetmore Clinic**

323 2nd St. • Wetmore, KS (785) **866-4775** I-F 7 a.m. - 4 p.m. - CLOSED WED

Holton Community Hospital

1110 Columbine Drive • Holton, KS (785) **364-2116** Toll Free 1-877-315-7291 www.holtonhospital.com

Home Health

Ann's Home Health Agency

"An Experienced and Professional Home Health Agency"

785-364-2952

Recover from your surgery, illness or injury at home.

Optometry

Dr. Brett Oxandale, Optometrist

4123 S.W. Gage Center Drive, Suite 126 Topeka, KS 66604 • PHONE (785) 273-6717

Comprehensive Eye Health Examination Contact Lens, Glasses, Treatment of Eye Diseases

Most Insurance Plans Accepted

NEW HOURS!

MONDAY - THURSDAY: 8 a.m. - 5 p.m. FRIDAY: 8 a.m. - 3 p.m.

Mental Health

KANZA

Mental Health Center 713 Idaho, Holton, Kan.

785-364-4536

After hours crisis numbers: 785-742-3666 785-364-4536

Call to be seen on the same day.


Hope, Help and Health

PROBLEM WITH

ALCOHOL OR DRUGS?

Call Dr. Ron Cobb DMin LCAC **Addiction Therapist**

at 785-305-0549



Pharmacy

Optometry

WAL★MART PHARMACY

U.S. 75 Hwy. S. • Holton, KS Hours: Monday - Friday: 8 a.m. - 7 p.m. Saturday: 9 a.m. - 7 p.m. Sunday: 10 a.m. - 6 p.m.

Phone: 785-364-4619

Bobbi McGrath - R. Ph. Pat Halton - R. Ph. Heather Crispin - R. Ph. Brooke Black - Pharm. D.

Medical Pharmacy

Holton Medical Center 1100 Columbine • Holton, KS 66436

(785) 364-2114 Mon. - Fri. 8 - 6 • Sat. 8 - noon After hours: 364-2116 Frank Gilliland, R. Ph. Joseph Gilliland, Pharm. D. Lesley Harris, R. Ph. Johnathan Schlodder, Pharm. D. FREE DELIVERY!

Veterinary

Banner Creek Animal Hospital Full Service Small & Large Animal Practice Fully Equipped Laboratory & Diagnostic Capabilities

Mon. - Fri. 8 a.m.-5:30 p.m. 22290 Hwy. 75
Sat. 8 a.m.-2 p.m. 364-4560 Holton Dan A. Degenhardt, DVM

HEARTLAND

VETERINARY HEALTH CENTER Drs. Don & Amy Sunday, D.V.M. Dr. Jessica Stallbaumer, D.V.M.
Complete care for both small & large animals
Hours. 8 a.m.- 5 p.m., M-F • 8 a.m. - noon, Sat.
2107 Frontage Rd., Holton • 364.4495

Experience Eye

Optometry

lifetime@yecare

Care Excellence!

Leslie Gallagher, O.D., FAAO Nicole Meerpohl, O.D. Stacey Looper, O.D.

- Comprehensive Family Eye
- **Health Examinations** Diagnosis and Treatment of Eye
- Diseases & Injuries
- Emergency Treatment Refractive Surgery Pre & Post Op.
- **Designer Eyewear Gallery Guaranteed Contact Lens Success**
- Two-Year Frame & Lens Warranty

We accept Medicare Assignment & Most Insurance Plans 121 W. 4th St., Holton

785-364-5000 After Hours Emergencies

Call 364-5888 www.lifetimeholton.com

Advertising Pays!

Ophthalmology

Randall J. Kresie, M.D.

Specializing in

Cataract, Glaucoma and Laser Surgery Medical eye care by referral

For appointments, call 785-233-0011

Clinic located in the office of Lifetime

Eye Care Surgery performed at **Holton Community** Hospital

Kientz Corner

By Beverly Ramey Newell

On July 30, the Pleasant Hill United Methodist Church congregation opened its worship service by singing "Lord, I Want To Be A Christian" and "King Of My Heart." The congregation was led by the praise choir and praise band.

The announcements included Lite Bite will be held at 5:15 p.m. on Aug. 9. The youth lockin will be held at 6:30 p.m. on Aug. 18. Cost is \$5 per person, and all upcoming seventh through 12th graders are invited to come and enjoy a night of games, movies, food and more.

A golf tournament will be held on Aug. 26 at Village Green north of Meriden. Volunteers are needed.

"Taste of Chocolate" will be held from 1 p.m. to 4 p.m. on Sept. 16.

The birthdays for July 30 through Aug. 5: Randy McKinney, July 30; Patricia Wilson, July 31; Brian Bach, Aug. 2; Ella Caudill, Aug. 3; Hailee Gower and Barbara Slimmer, Aug. 4; and Raiven Knight and Cody Pittman, Aug. 5.

The anniversary for the week was Dean and Carol Steward, July 31

July 31.
Mary Smith asked Pastor Jin, his wife, Sun, and their children to come forward. Mary told them that the congregation was so happy to have them in our church family. Mary presented them with a "love" gift from the congregation.

congregation.
Gary Domer asked the following to come forward: Deb Mannell, office administrator; Michelle Caudill, youth director; Greg Baldwin, director of music ministry; Mary Smith, organist; and Marty Ransdell, organist. Gary thanked them for all they do for our church. He gave each one a small gift.

Debbie Watson, chair of the education committee, had all the volunteers who helped with Vacation Bible School stand. The congregation thanked them. Debbie had a movie clip shown of VBS called "Hero: Discover Your Strength In God." After the movie clip, all the children came forward and sang three songs they learned at VBS. At the end, they shouted, "Do good, keep peace and go after it! I am God's hero!"

The men's gospel choir sang "I'll Fly Away." Those singing were Gary Domer, Ron Griffiths, Clifford Hurst, Bruce Lanning, Dave Link, Bruce Tomlinson and John Wilson. They were accompanied by Greg Baldwin on the piano and Dr. Steve Noble on the drums.

Eva Noble sang "It Is I Lord." She accompanied herself on the piano.

Sam Feleay read the scripture Matthew 13:3-8. The sermon "Debriefing Summer: VBS And Institute" was given by the Rev. Hyun-Jin Cho, Ella Caudill, Sam Feleay, Ashley Sadler and Seth Sauer.

The four youth (Ella, Sam, Ashley and Seth) answered questions about institute from the rev. Jin. They all enjoyed the community gathering time.

They learned more about the Bible and God. They participated in Bible skits and trivia night. They learned not to judge people but to understand them. Help other people and invite them into your life.

They learned about mercy, to be kind, have compassion, forgive, be grateful and be a blessing. They learned about justice, the quality of being righteous, fairness and of sound reason. Be more involved with others in our community.

Matthew 13:23 says, "But as for what was sown on good soil, this is the one who hears the word and understands it, who indeed bears fruit and yields in one case 100 fold, in another 60 and in another 30."

The communion elements were served by Pastor Jin, Sam Feleay, Seth Sauer, Ella Caudill, Ashley Sadler and one other

youth.

The closing hymn was "We Are The Church." Those assisting with the service were Greg Baldwin, organist; Dr. Steve Noble, on drums; Alex Adame, Kevin Feleay, Michelle Caudill and Yvonne Etzel, singers; John Wilson, song leader; Deb Mannell, sound system; and Andrew Patton, Zach Patton, Seth Sauer and Bailey Wright, usher team.

On July 30, Dick and Beverly Newell were supper guests of Kenny, Yvonne, Audrey and Cara Etzel in Topeka.

CHECK OUT TODAY'S
Recorder Classifieds
Something For Everyone!



The Holton High School cheerleaders participated in the recent fair parade. Shown here are, left to right, Megan Lierz, Savanna Booth, Megan Mercer, Macy Pruitt, Faith Holaday, Jacee Barnes, Annika Bergsten and Carly Raney.

Photo by Ali Holcomb

Public Notice

 $(Published\ in\ The\ Holton\ Recorder,\ Holton,\ Kansas,\ on\ Monday,\ Aug.\ 7,\ 2017.)$

STATE OF KANSAS Budget Form USD-A

2017-2018

USD 337 - ROYAL VALLEY

NOTICE OF HEARING 2017-2018 BUDGET

USD#

337

L62t1

The governing body of Unified School District 337 will meet on the 21st day of August, 2017 at 7:30 PM, at 101 W. Main Street, Mayetta, KS 66509 for the purpose of hearing and answering objections of taxpayers relating to the proposed use of all funds and the amount of tax to be levied. Detailed budget information (including budget profile) is available at district office and will be available at this hearing.

The Amount of 2017 Tax to be Levied and Expenditures (published below) establish the maximum limits of the 2017-2018 Budget. The "Est. Tax Rate" in the far right column, shown for comparative purposes, is subject to slight change depending on final assessed valuation.

	[2015-2016 Ac		2016-2017 Actual		PROPOSED BUDGET 2017-2018			
			Actual		Actual		Amount of 2017	Est.	
	Code	Actual	Tax	Actual	Tax		Tax to	Tax	
	99	Expenditures	Rate*	Expenditures	Rate*	Expenditures	be Levied	Rate*	
	Line	(1)	(2)	(3)	(4)	(5)	(6)	(7)	
OPERATING .									
General	06	8,719,891	20.000	7,216,880	20.000	6,780,506	568,125	20.000	
Supplemental General (LOB)	08	2,287,502	19.897	2,287,502	19.405	2,187,022	546,644	17.158	
SPECIAL REVENUE									
Adult Education	10	0	0.000	0	0.000	0	0	0.000	
Adult Supplemental Education	12	0		0		0			
Bilingual Education	14	0		0	[0			
Virtual Education	15	0		0		0			
Capital Outlay	16	836,207	8.000	862,581	8.000	1,380,000	254,868	8.000	
Driver Training	18	9,301		9,176		18,000			
Extraordinary School Program	22	64,099		51,463	[86,550			
Food Service	24	473,357		451,277		528,000	i		
Professional Development	26	36,106		27,080	i i	44,000			
Parent Education Program	28	67,649		40,095	1 1	62,600			
Summer School	29	0		0	1 1	20,000			
Special Education	30	1,355,073		1,342,341	1 1	1,563,310			
Career and Postsecondary Education	34	195,669		195,106	1 1	232,500			
Special Liability Expense Fund	42	0	0.000	0	0.000	0	o	0.000	
School Retirement	44	0	0.000	0	0.000	0	0	0.000	
Extraordinary Growth Facilities	45	0	0.000	0	0.000	0	0	0.000	
Special Reserve Fund	47	0		0					
Federal Funds	07	304,224		303,566	1 [314,150			
Gifts and Grants	35	44,371		8,961	1 1	27,700			
At Risk (4Yr Old)	11	0		0	1 1	0			
Cost of Living	33	0	0.000	0	0.000	0	o	0.000	
At Risk (K-12)	13	477,920		417,044		791,000			
Declining Enrollment	19	0	0.000		0.000	0	0	0.000	
2017-2018		2015-2016 Actual		2016-2017 Actual		PROPOSED BUDGET 2017-2018			
			Actual		Actual		Amount of 2017	Est.	
	Code	Actual	Tax	Actual	Tax		Tax to	Tax	
Fund—Continued	99	Expenditures	Rate*	Expenditures	Rate*	Expenditures	be Levied	Rate*	

ACINISK (#TT Old)	L	V		U		νĮ		
Cost of Living	33	0	0.000	0	0.000	0	0	0.000
At Risk (K-12)	13	477,920		417,044		791,000		
Declining Enrollment	19	0	0.000	0	0.000	0	0	0.000
2017-2018		2015-2016 Actual		2016-2017 Actual		PROPOSED BUDGET 2017-2018		
			Actual		Actual		Amount of 2017	Est.
	Code	Actual	Tax	Actual	Tax		Tax to	Tax
Fund—Continued	99	Expenditures	Rate*	Expenditures	Rate*	Expenditures	be Levied	Rate*
	Line	(1)	(2)	(3)	(4)	(5)	(6)	(7)
KPERS Special Retirement Contribution	51	490,136		480,471		735,121		
Contingency Reserve	53	0		0				
Textbook & Student Material Revolving	55	43,875		16,474		1		1
Activity Fund	56	95,197	ļ.	128,784	1			
Tuition Reimbursement Fund	57	0		0		0	14	
DEBT SERVICE				1 1 1 1 1 1 1 1 1 1 1 1 1 1 1 1 1 1 1				
Bond and Interest #1	62	0	0.000	0	0.000	0	0	
Bond and Interest #2	63	0	0.000	0	0.000	0	0	
No-Fund Warrant	66	0	0.000	0	0.000	0	0	0.000
Special Assessment	67	0	0.000	0	0.000	0	0	
Temporary Note	68	0	0.000	0	0.000	0	0	0.000
COOPERATIVES**								
Special Education	78	0		0		0		
TOTAL USD EXPENDITURES	100	15,500,577	47.897	13,838,801	47.405	14,770,459	1,369,637	45.158
Less: Transfers	105	4,780,603	XXXXXXX	3,158,179	XXXXXXX	2,471,828	XXXXXXXXXX	XXXXXXXX
NET USD EXPENDITURES	110	10,719,974	XXXXXXX	10,680,622	XXXXXX	12,298,631	XXXXXXXXX	XXXXXXXX
TOTAL USD TAXES LEVIED	115	1,373,819	XXXXXX	1,413,269	XXXXXXX	1,369,637	XXXXXXXXX	XXXXXXXX
OTHER	_					7		
Historical Museum	80	0	0.000	0	0.000	o	0	0.000
Public Library Board	82	0				0	0	
Public Library Board Employee Benefits	83	0				0	0	
Recreation Commission	84	0				Ö	0	
Rec Comm Emp Benefits & Spec Liab	86	0			The second second second	0	0	
TOTAL OTHER	120	0				0	0	
TOTAL TAXES LEVIED	125	1,373,819		1,413,269		1,369,637		0.000
Assessed Valuation - General Fund	128	\$26,671,962	1	\$27,808,874	1 1	\$28,406,249		
Assessed Valuation - All Other Funds	130	\$30,100,043	1	\$31,250,568	1 1	\$31,858,524		
Outstanding Indebtedness, July 1	100	2015	ı	2016	1 1	2017		
General Obligation Bonds	135	0	ſ	0		0		
Capital Outlay Bonds	140	0	1	0		Ö		
Temporary Note	145	0	1	0		0		
No-Fund Warrant	150	n	1	0	1 1	0		
Lease Purchase Principal	153	3,040,000	1	2,695,000	1 1	2,340,000		
1 TOTAL USD DEBT /	155	3,040,000		2,695,000		2,340,000		1
/	1.00	0,0,000	1) 1 1	//

Tax Rates are expressed in Mills

** Sponsoring District Only

Jackson County 2016 Delinquent Tax List

(First published in The Holton Recorder, Holton, Kan., on Monday, Aug. 7, 2017.)

SALE OF JACKSON COUNTY - NOT FINAL SALE NOTICE ROBERTSON, SHIRLEY M; TR IS HEREBY GIVEN THAT LINDA GERHARDT, TREASURER OF JACKSON COUNTY, KANSAS WILL SELL AT MY OFFICE IN THE CITY OF HOLTON ON THE FIRST TUESDAY IN SEPTEMBER, 2017 THE FOLLOWING LANDS AND TOWN LOTS SITUATED IN SAID COUNTY AND STATE, UNLESS SAID TAXES AND CHARGES ARE PAID BEFORE THE DATE OF SALE. SALE WILL BE MADE TO JACKSON COUNTY ONLY, NOT TO ANY INDIVIDUALS AS PROVIDED BY STATUTE OF KANSAS 79-2301. LISTED BELOW IS A CERTIFIED LIST OF DELINQUENT REAL ESTATE TAXES FOR TAX YEAR 2016.

CIRCLEVILLE

BROWNING, ANNETTA L Prop Addr: 303 GRANT ST 66416 CIRCLEVILLE (O.T.), E28 LOT 4 & W35 LOT 3 BLK 3 SECTION 21 TOWNSHIP 06 RANGE 14E

DELANY, HEATH Prop Addr: SHERIDAN ST 66416 CIRCLEVILLE (O.T.) , LOT 1 BLK 7 & BEG SW/C SAID LOT S22.5 E24 N22.5 W24 TO POB

DELANY, HEATH Prop Addr: 201 LINCOLN ST 66416 CIRCLEVILLE (O.T.) , BEG SE/C BLK 7 W100 N80 E100 S80 TO POB SECTION 21 TOWNSHIP

TESSENDORF, MARY E Prop Addr: 200 SEMINARY ST 66416 S21 , T06 , R14E , ACRES 10.6 , BEG 647N SW/C SE/4 SE/4 E264 S11 E95 S10 E81 N710 147.24

TESSENDORF, MARY E Prop Addr: 201 SEMINARY ST 66416 SEMINARY ADDITION , N25 LOT 9 & LOT 10 LESS BEG NW/C LOT 9 S25 E100 N120 W100 435.58

THORTON, TERRI Prop Addr: 307 LINCOLN ST 66416 CIRCLEVILLE (O.T.), LOT 8 BLK 8 SECTION 21 TOWNSHIP 06 RANGE 14E 249.14

HOLTHAUS, EDITH Prop Addr: 301 OAK ST 66418 S28 , T09 , R13E , LOTS 45 & 47 NORA AVE 605.12

JOHNSON, DE ELLA A & CYNTHIA LEE C/O PENDLETON, RYAN Prop Addr: 519 JACKSON AVE 66418 DAVID, LOTS 5,7,9 & 11 JACKSON AVE SECTION 28 TOWNSHIP 09 RANGE 13E

KELLER, FRED C Prop Addr: 519 WASHINGTON AVE 66418 DAVID , LOTS 1 THRU 9 WASHINGTON AVE (ODD) SECTION 28 TOWNSHIP 09 RANGE 13E 774.69

MCMILLIN, H JOE & VIRGINIA C Prop Addr: 504 DELIA AVE 66418 DAVID (1ST ADD.) , LOTS 18,20,22 & 24 DELIA AVE SECTION 28 TOWNSHIP 09 RANGE 816.92

MELECHINSKY, GARY A & REBECCA ADAMS Prop Addr: 403 NORA AVE 66418 DAVID (1ST ADD.) , LOTS 39,41 & 43 NORA AVE SECTION 28 TOWNSHIP 09 RANGE 13E 426.04

WILSON, ROBERT H & HELEN J Prop Addr: 203 EAST ST 66418 DELIA (O.T.) , LOTS 61,63,65 & 67 EAST ST SECTION 28 TOWNSHIP 09 RANGE 13E 395.87

DENTSON ANDERSON, PAUL L

Prop Addr: 400 SECOND ST 66419 DENISON (O.T.) , LOTS 51,53,55,57 WESTERN AVE SECTION 33 TOWNSHIP 07 RANGE

CAPPLEMAN, EDWILL Prop Addr: 308 WESTERN AVE 66419 DENISON (O.T.) , LOTS 86-108 WESTERN AVE (EVEN) SECTION 33 TOWNSHIP 07 RANGE 16E

CLARK, CARROL Prop Addr: 206 HIGHLAND AVE 66419 DENISON (O.T.) , LOTS 72-78 HIGHLAND AVE (EVEN) SECTION 33 TOWNSHIP 07 RANGE 16E

ELLIS, AMBER D Prop Addr: 304 SECOND ST 66419 DENISON (O.T.) , LOTS 50-56 WESTERN AVE (EVEN) SECTION 33 TOWNSHIP 07 RANGE 16E

GEORGE, CHARLES V & PENNY KAY Prop Addr: 507 CENTRAL AVE 66419 DENISON (O.T.) , LOTS 151-169 CENTRAL AVE (ODD) ALONG WITH 1/2 ADJ VAC STREET

GREEVE, RICHARD L Prop Addr: 103 SECOND ST 66419 DENISON (O.T.) , E80 FT LOTS 44,46 & 48 CENTRAL AVE SECTION 33 TOWNSHIP 07 RANGE

HARDS, GARY R & VIVA M Prop Addr: 506 CENTRAL AVE 66419 DENISON (O.T.) , LOTS 160 THRU 168 EVEN CENTRAL AVE ALONG WITH 1/2 ADJ VAC

HARRIS, JEFF Prop Addr: 207 HIGHLAND AVE 66419 DENISON (O.T.) , LOTS 75-79 HIGHLAND AVE (ODD) SECTION 33 TOWNSHIP 07 RANGE 16E 130.85

HOPKINS, JASON R & KIM E Prop Addr: 302 HIGHLAND AVE 66419 DENISON (O.T.) , LOTS 86-92 HIGHLAND AVE (EVEN) SECTION 33 TOWNSHIP 07 RANGE 16E 1,023.15

HOPKINS, KARI J Prop Addr: 101 HIGHLAND AVE 66419 DENISON (O.T.) , LOTS 29 & 31 HIGHLAND AVE SECTION 33 TOWNSHIP 07 RANGE 16E

LAMASTUS, RAY & BARBARA K Prop Addr: 202 FOURTH ST 66419 DENISON (O.T.) , LOTS 110-120 HIGHLAND AVE (EVEN) SECTION 33 TOWNSHIP 07 RANGE 696.07

LOVELL, LONNIE D & CAROL A Prop Addr: 601 EASTERN AVE 66419 DENISON (O.T.) , LOTS 171-183 EASTERN AVE (ODD) ALONG WITH 1/2 ADJ VAC SIXTH

212.45 MCGUIRE, VIVIAN GAIL Prop Addr: 407 CENTRAL AVE 66419 DENISON (O.T.) , LOTS 135-139 CENTRAL AVE (ODD) SECTION 33 TOWNSHIP 07 RANGE

675.12

MONTGOMERY, BRIAN D & NICOLE L Prop Addr: 306 CENTRAL AVE 66419 DENISON (O.T.) , LOTS 100-108 CENTRAL AVE (EVEN) SECTION 33 TOWNSHIP 07 RANGE $\mbox{\%}$ NELSON, JAMES DAVID & TAMARRA Prop Addr: 301 EASTERN AVE 66419 S33 , T07 , R16E , LOTS 81-89 EASTERN AVE (ODD)

SIEBERT, SANDRA M % CLINKENBEARD, CALEB Prop Addr: 307 HIGHLAND AVE 66419 DENISON (O.T.) , LOTS 103-109 HIGHLAND AVE (ODD) SECTION 33 TOWNSHIP 07 RANGE 385.97

STEWART, RAGINA M Prop Addr: 211 CENTRAL AVE 66419 DENISON (O.T.) , LOTS 75-79 CENTRAL AVE (ODD) SECTION 33 TOWNSHIP 07 RANGE 16E

SWEANY, ROGER L Prop Addr: 102 K-16 HWY 66419 DENISON (O.T.) , BEG 57.9S NW/C LOT 18 CENTRAL AVE S TO SW/C LOT 10 CENTRAL AVE

VILLINES, RENEE M; JOHNSON, DARIN L Prop Addr: 303 CENTRAL AVE 66419 DENISON (O.T.) , LOTS 85 THRU 97 (ODD) CENTRAL AVE SECTION 33 TOWNSHIP 07 RANG

329.84 **HOLTON**

BOTTENBERG, KARI A

193.26

13.14

492.64

ACKERMAN, LOIS & FULKERSON, DANIEL Prop Addr: 717 NEW JERSEY AVE 66436 HOLTON (O.T.) , LOT 91 NEW JERSEY AVE SECTION 03 TOWNSHIP 07 RANGE 15E

642.03 APTURE C/O CPI Prop Addr: 818 WISCONSIN AVE 66436 HOLTON (O.T.) , LOT 106 WISCONSIN AVE SECTION 03 TOWNSHIP 07 RANGE 15E

BAILEY, KENNETH F & CINDIE Prop Addr: 400 INDIANA AVE 66436 DRAKE & FENN'S SUB. NO 1 , LOT 2 INDIANA AVE LESS RD ROW SECTION 03 TOWNSHIP 07 2,048.97

1,530.22

46.64

2,382.30

505.03

150.38

1,061.16

BICKFORD, KEVIN Prop Addr: 625 OHIO AVE 66436 HOLTON (O.T.) , LOT 83 & N/2 LOT 81 OHIO AVE SECTION 03 TOWNSHIP 07 RANGE 15E 1,935.59

INTERSTATE ADD. , LOTS 16,17 & 18 BLK 9 TOPEKA AVE SECTION 09 TOWNSHIP 07 RANGE 498.84 BROCKMAN, SCOTT D, PENNY J, CODY D Prop Addr: 215 LINCOLN AVE 66436

Prop Addr: 200 TOPEKA AVE 66436

INTERSTATE ADD. , LOTS 31 & 32 BLK 9 LINCOLN AVE SECTION 09 TOWNSHIP 07 RANG 1,409.30 BUEHLER, CAROL I & DAROLD JAY Prop Addr: 612 WISCONSIN AVE 66436

AVE SECTION 03 TOWNSHIP 07 RANGE 15E 1,138.66 BURGET, GEORGE L & DOROTHY H Prop Addr: TENTH ST 66436

HOLTON (O.T.) , W125 LOT 76 WISCONSIN

 $\tt S03$, $\tt T07$, $\tt R15E$, $\tt BEG$ $\tt 742.5N$ & 1320E $\tt SW/C$ NW/4 N235 TO C/L OF ELK CRK W140 CABALLERO, LETICIA Prop Addr: 607 NEW YORK AVE 66436 HOLTON (O.T.) , LOT 73 NEW YORK AVE SECTION 03 TOWNSHIP 07 RANGE 15E

1,270.62 CHILDERS, JUDY L Prop Addr: 609 OHIO AVE 66436 HOLTON (O.T.) , N/2 LOT 73 & S/2 LOT 75 OHIO AVE SECTION 03 TOWNSHIP 07 RANGE

243.08 CLARK, HOWARD DAVID Prop Addr: 426 NEW JERSEY AVE 66436 HOLTON (O.T.) , LOT 56 NEW JERSEY AVE SECTION 03 TOWNSHIP 07 RANGE 15E

292.82 CONGER, TWILA I; TR C/O LEON CONGER Prop Addr: 704 MINNESOTA AVE 66436 DRAKE & FENN'S SUB. NO 1 , LOTS 30,32 & W/2 LOT 28 MINNESOTA AVE & ADJ VAC ALLE

> DEVADER, DOUGLAS W; FUQUA, MARY E Prop Addr: 1001 NEW JERSEY AVE 66436 ELK GROVE ADD. , LOTS 1 & 3 NEW JERSEY AVE SECTION 03 TOWNSHIP 07 RANGE 15E 516.92

DPJP SERVICES KANSAS, LLC Prop Addr: 722 NEW JERSEY AVE 66436 HOLTON (O.T.) , LOT 96 NEW JERSEY AVE SECTION 03 TOWNSHIP 07 RANGE 15E

719.05 EDWARDS, DENNIS J Prop Addr: 620 VERMONT AVE 66436 HOLTON (O.T.) , LOT 82 VERMONT AVE SECTION 03 TOWNSHIP 07 RANGE 15E

> EDWARDS, DENNIS JAMES Prop Addr: 415 WISCONSIN AVE 66436 HOLTON (O.T.) , LOT 49 WISCONSIN AVE SECTION 03 TOWNSHIP 07 RANGE 15E 1,102.52

FLOYD, TIMOTHY L & LINDA K Prop Addr: 825 PENNSYLVANIA AVE 66436 HOLTON (O.T.) , LOT 111 PENNSYLVANIA AVE SECTION 03 TOWNSHIP 07 RANGE 15E

FORD, LORI LYNN Prop Addr: 902 KANSAS AVE 66436 UNIVERSITY ADD. , LOTS 2 & 4 BLK C KANSAS AVE SECTION 04 TOWNSHIP 07 RANGE GALSTER, LEROY

Prop Addr: 522 NEW YORK AVE 66436 HOLTON (O.T.) , S52.5 LOT 68 & N15 LOT 66 NEW YORK AVE SECTION 03 TOWNSHIP 07 HARRIS, ERIC W

Prop Addr: 407 INDIANA AVE 66436 DRAKE & FENN'S SUB. NO 1 , LOT 7 INDIANA AVE SECTION 03 TOWNSHIP 07 RANGE 15E HELLER, JOSEPH WAYNE

% HUSKEY, CASEY & DOTY, JAMEY Prop Addr: 709 PENNSYLVANIA AVE 66436 HOLTON (O.T.) , LOT 89 PENNSYLVANIA AVE SECTION 03 TOWNSHIP 07 RANGE 15E HELLER, JOSEPH WAYNE Prop Addr: 425 W SECOND ST 66436 WILSON'S ADDITION , LOTS 10,11 & 12

HOAGLAND, JAMES W & NORMA Prop Addr: 901 WASHINGTON AVE 66436 UNIVERSITY ADD. , LOTS 1,3 & 5 BLK K & ADJ N/2 OF VAC NINTH ST SECTION 04 2,284.96

SECTION 09 TOWNSHIP 07 RANGE 15E

HOPKINS, EVERETT & PATTY Prop Addr: 523 W TENTH ST 66436 UNIVERSITY ADD. , LOTS 36,38 & 40 & VAC ALLEY ADJ & W6 LOTS 37 & 39 SECTION 04 808.68

JEFFERSON, JEFFERY Prop Addr: 206 NEW JERSEY AVE 66436 HOLTON (O.T.) , LOT 18 NEW JERSEY AVE SECTION 10 TOWNSHIP 07 RANGE 15E 236.79 JOHNSON, RHONDA J Prop Addr: 517 PENNSYLVANIA AVE 66436 HOLTON (O.T.), S03, T07, R15E, LOT 65

527.02 KOGER, WILLIAM C & CAROLYN A % LORI FORD Prop Addr: 525 PENNSYLVANIA AVE 66436 HOLTON (O.T.) , LOT 69 PENNSYLVANIA AVE SECTION 03 TOWNSHIP 07 RANGE 15E

PENNSYLVANIA AVE SECTION 03 TOWNSHIP 07

1,019.19 LONGHOFER, JAMES G & BRANDEE L Prop Addr: 410 IOWA AVE 66436 HOLTON (O.T.) , LOT 48 IOWA AVE SECTION 04 TOWNSHIP 07 RANGE 15E 2,452 2,452.67 LUNDIN, CHAD Prop Addr: DAKOTA AVE 66436 VETTER'S 4TH ADD. , N/2 LOT 57 DAKOTA AVE SECTION 04 TOWNSHIP 07 RANGE 15E 48.03

Prop Addr: 203 VERMONT AVE 66436 HOLTON (O.T.) , LOT 15 & S30 LOT 17 VERMONT AVE SECTION 10 TOWNSHIP 07 RANG 1,176.86

MCCAMMON, CHAD & STEPHANIE

MEISTER, SANDRA L C/O CLAYCAMP, SANDRA Prop Addr: 518 WISCONSIN AVE 66436 HOLTON (O.T.) , LOT 66 WISCONSIN AVE SECTION 03 TOWNSHIP 07 RANGE 15E

1,163.93 MEYER, LYNNA & CAROL JOYCE; TR % STITES, FLOYD R JR & JEANETTE Prop Addr: 224 W SECOND ST 66436 HOLTON (O.T.) , LOT 16 WISCONSIN AVE SECTION 10 TOWNSHIP 07 RANGE 15E 787.37 MONTGOMERY, NOEL R & MEGAN L Prop Addr: FIRST ST 66436 S10, T07, R15E, BEG 50S C/L OF S END NEW

JERSEY AVE S786.8 TO POB E265 N145 W265 257.54 MOORE, CLIFFORD C C/O MOORE, TEDDY Prop Addr: 935 IOWA AVE 66436 UNIVERSITY ADD. , LOTS 35,37,39 & N/2

LOT 33 BLK C IOWA AVE SECTION 04 MORRIS, ELLIOTT D Prop Addr: 802 VERMONT AVE 66436 HOLTON (O.T.) , LOT 100 VERMONT AVE SECTION 03 TOWNSHIP 07 RANGE 15E 440.41 OWENS, ROBERT T

39.38

1,779.79

1,513.72

HOLTON (O.T.) , LOT 41 NEW JERSEY AVE SECTION 10 TOWNSHIP 07 RANGE 15E 1,782.29 PAYLESS AUTO SALVAGE C/O LOVVORN, JIMMY Prop Addr: VERMONT AVE 66436

Prop Addr: 323 NEW JERSEY AVE 66436

3,321.21 PHILLIPS, ROBERT & BETTY Prop Addr: 301 WISCONSIN AVE 66436 HOLTON (O.T.) , S57 LOT 29 WISCONSIN AVE SECTION 10 TOWNSHIP 07 RANGE 15E 577.79

S03, T07, R15E, ACRES BEG SE/C OF NW/4

N639.79 W159.44 TO POB SW97.17 NW288.04

PRAIRIE HEARTH, L.L.C. % MICK, SIRENA RAE & POREY, JOSEPH M Prop Addr: 203 OHIO AVE 66436 HOLTON (O.T.) , LOT 15 OHIO AVE SECTION 10 TOWNSHIP 07 RANGE 15E 666 666.28 RUSSELL, LISA A Prop Addr: 413 ILLINOIS AVE 66436 DRAKE & FENN'S SUB. NO 1 , LOTS 15 & S/2 LOT 17 ILLINOIS AVE SECTION 03 TOWNSHIP

RUSSELL, LISA A; MORGAN, DAVID Prop Addr: 230 TOPEKA AVE 66436 INTERSTATE ADD. , LOTS 4,5 & 6 BLK 9 TOPEKA AVE SECTION 09 TOWNSHIP 07 RANGE

SCHEID INC Prop Addr: ROGERS DR 66436 HOLTON INDUSTRIAL PARK , LOT 8 & 9 LESS E100 FT LOT 8 SECTION 33 TOWNSHIP 06 340.41

SCHEID, RUSSELL; SPIKER, TERESA M Prop Addr: FRONTAGE RD 66436 HOLTON INDUSTRIAL PARK , E100 FT LOT 8 SECTION 33 TOWNSHIP 06 RANGE 15E 262.31

SCHEID, RUSSELL; SPIKER, TERESA M Prop Addr: FRONTAGE RD 66436 HOLTON INDUSTRIAL PARK , BEG NE/C SW/4 W217.8 TO POB W70 S300 E70 N300 TO POB 244.35

SNYDER, HARPER; SNYDER TATUM P Prop Addr: 915 PENNSYLVANIA AVE 66436 ${\tt S03}$, ${\tt T07}$, ${\tt R15E}$, ${\tt BEG}$ 230N NE/C LOT 111 PENN AVE N70 W187 S70 E187 TO POB

SNYDER, SHARON E Prop Addr: 652 W FOURTH ST 66436 $\mathtt{S04}$, $\mathtt{T07}$, $\mathtt{R15E}$, \mathtt{BEG} 240E NE INTERSEC FOURTH ST & COLORADO AVE E83.4 E29.1 2,715.61

STENGER, GLENDA L & STEVEN J Prop Addr: 415 VERMONT AVE 66436 HOLTON (O.T.) , LOT 49 VERMONT AVE SECTION 03 TOWNSHIP 07 RANGE 15E 795.10 STEWART, RAGINA M Prop Addr: 128 W FIFTH ST 66436 HOLTON (O.T.) , LOT 12 LESS D6.5 OF

3,191.30 TECCHIO, CAROL A & PARISI, MELODY Prop Addr: 425 WISCONSIN AVE 66436 HOLTON (O.T.) , LOTS 53 & 55 WISCONSIN AVE SECTION 03 TOWNSHIP 07 RANGE 15E

S60.5 PARK AVE SECTION 03 TOWNSHIP 07

1,555.19 WHEELER, KENT M Prop Addr: 432 COLORADO AVE 66436 FAIRCHILD'S SUB. , LOT 6 SECTION 09

TOWNSHIP 07 RANGE 15E 662.69 WHEELER, KENT M Prop Addr: 303 KANSAS AVE 66436 KELSO'S ADDITION , LOT 27 KANSAS AVE SECTION 09 TOWNSHIP 07 RANGE 15E 505.92

943.39 WILSON, ALAN Prop Addr: 201 NEW YORK AVE 66436 HOLTON (O.T.) , LOT 15 NEW YORK AVE SECTION 10 TOWNSHIP 07 RANGE 15E 273.14 WINGENDER, PHILLIP J; TR Prop Addr: 517 VERMONT AVE 66436 HOLTON (O.T.) , LOT 65 VERMONT AVE SECTION 03 TOWNSHIP 07 RANGE 15E

> 1,450.45 (continued to page 9)

```
HOLTON RECORDER, MONDAY, AUG. 7 2017, PAGE 9
(HOLTON - continued from page 8)
                                                  EICHELBERGER, PATTY
                                                                                                    TRAXLER, RICHARD D & JENNIFER L
                                                    Prop Addr: 516 SUPERIOR ST 66516
                                                                                                      Prop Addr: 310 PRATT ST 66552
WINGENDER, PHILLIP J; TR
                                                    RAILROAD ADD. (NETAWAKA) , S105 LOTS 1,2
                                                                                                      WHITING (O.T.), S27, T05, R16E, LOTS 20
  Prop Addr: 431 HILLCREST DR 66436
                                                    & 3 BLK 8 SECTION 22 TOWNSHIP 05 RANGE
                                                                                                      & 21 BLK 11 SECTION 27 TOWNSHIP 05 RANGE
  ROSSER ADDITION , W62 LOT 1 BLK 3 & BEG
  SW/C LOT 1 N100 W18 S100 E18 TO POB
                                                  HOWLAND, JAMES E & CAROL J
                                                                                                    VALENZUELA, CHRIS
                                       1,568.43
                                                    Prop Addr: 405 KANSAS ST 66516
                                                                                                      Prop Addr: 312 THIRD ST 66552
WOLF, CHRISTINA; MARTIN, DARRIN
Prop Addr: 325 VERMONT AVE 66436
                                                                                                      WHITING (O.T.) , ACRES 0.5 , BEG SW/C BLK 34 N238 E97 S216 W118 TO POB SECTION
                                                    NETAWAKA (O.T.) , LOTS 11,12,13 BLK 4
                                                    SECTION 22 TOWNSHIP 05 RANGE 15E
  HOLTON (O.T.) , LOT 41 VERMONT AVE
                                                                                            852,12
                                                                                                    WILLIAMS, TODD E; WILLIAMS, DALE C
Prop Addr: 108 WHITING ST 66552
  SECTION 10 TOWNSHIP 07 RANGE 15E
                                                  MORFITT, TED JR & BARB
                                                    Prop Addr: 310 SUPERIOR ST 66516
                                       1,129.87
WOLTJE, JASON D & MELANIE R
                                                    RAILROAD ADD. (NETAWAKA) , LOTS 9 & 10
                                                                                                      WHITING (O.T.) , LOTS 8 & 9 BLK 26
                                                    BLK 17 SECTION 22 TOWNSHIP 05 RANGE 15E
  Prop Addr: 417 COLORADO AVE 66436
                                                                                                      SECTION 27 TOWNSHIP 05 RANGE 16E
  \mathtt{S04}^{\mathtt{T}}, \mathtt{T07} , \mathtt{R15E} , \mathtt{BEG} 360S SW INTERSEC
                                                                                             73.27
                                                                                                                                              290.04
  COLORADO AVE & FIFTH ST W160 S60 E60 S5
                                                  MORFITT, TED R JR & BARBARA A
                                       1,340.17
                                                    Prop Addr: CHURCH ST 66516
                                                                                                    ADRIAN
                                                    NETAWAKA (O.T.) , LOTS 11,12 & W12 OF
                                                                                                    HLADKY, SHAWN Prop Addr: 178TH RD 66422
                                                    LOT 13 BLK 2 SECTION 22 TOWNSHIP 05
                                                                                                      \texttt{S12} , \texttt{T08} , \texttt{R12E} , \texttt{ACRES} 77.8 , \texttt{N/2} \texttt{SW/4}
ANNO, RICKY L & KIMBERLY K
                                                                                                      LESS RD ROW
                                                                                                                                              541.34
  Prop Addr: 200 E FOURTH ST 66440
                                                  MORFITT, TED R JR & BARBARA
                                                                                                    HLADKY, SHAWN Prop Addr: 178TH RD 66422
  S23 , T09 , R15E , BEG 50E SE/C LOT 36
CENTRAL AVE N160 E158 S160 W160 TO POB
                                                    Prop Addr: DEANE ST 66516
                                                                                                      S12, T08, R12E, ACRES 77.79, W/2 SE/4
                                                    NETAWAKA (O.T.), S22, T05, R15E, ACRES
                                                                                                      LESS BEG W1317.55 NE/C SE/4 S2650.29
                                         483.88
                                                    3.8, BEG 228.08N SE/C NW/4 W619.5 N267
                                                                                                                                              254.32
BAILEY, KENNETH F & CINDIE LEE
                                                                                              5.77 HLADKY, SHAWN Prop Addr: 178TH RD 66422
  Prop Addr: 113 E FOURTH ST 66440
                                                  MULLINS, TRAVIS J
                                                                                                      S12 , T08 , R12E , ACRES 39.0 , SW/4
  HOYT (O.T.) , E56.67 LOTS 40 & 42 HIGHLAND AVE SECTION 23 TOWNSHIP 09
                                                    Prop Addr: 435 CHURCH ST 66516
                                                                                                      NE/4 LESS RD ROW
                                                    RAILROAD ADD. (NETAWAKA) , LOTS 8,9 & 10
                                                                                                    HLADKY, SHAWN Prop Addr: 166TH RD 66422
                                       6,994.32
                                                    BLK 19 SECTION 22 TOWNSHIP 05 RANGE 15E
                                                                                                      \mathrm{S13} , \mathrm{T08} , \mathrm{R12E} , \mathrm{ACRES} 75.3 , \mathrm{S/2} \mathrm{SW}/4
BAILEY, KENNETH R Prop Addr: FIFTH ST 66440
                                                                                                      LESS BEG 1209.2E SW/C SW/4 E336.7
  LONG'S 2ND ADD. , LOTS 1 & 2 SECTION 23
                                                  RODRIGUEZ, PATRICIA D
                                                                                                                                            1,078.12
  TOWNSHIP 09 RANGE 15E
                                          32.32
                                                    Prop Addr: 414 COMMERCIAL ST 66516
                                                                                                    HLADKY, SHAWN Prop Addr: 166TH RD 66422
EVANS, CARA L
                                                    NETAWAKA (O.T.) , E26 LOT 16 & W20 LOT
                                                                                                      S24 , T08 , R12E , ACRES 72.8 , N/2 NW/4 LESS RD ROW & LESS N242 OF W180 & LESS
  Prop Addr: 104 HIGHLAND AVE 66440
                                                    17 BLK 7 SECTION 22 TOWNSHIP 05 RANGE
  HOYT (O.T.) , LOTS 6 & 8 HIGHLAND AVE
                                                                                                                                            1,295.17
  SECTION 23 TOWNSHIP 09 RANGE 15E
                                                  SMITH, CHARLES & ANGELA
                                                                                                    JONES, ROBERT H & BEVERLY C
                                       1,195.20
                                                    Prop Addr: 430 MAIN ST 66516
                                                                                                      Prop Addr: 166TH RD 66422
EVANS, CARA L Prop Addr: CENTRAL AVE 66440
                                                    RAILROAD ADD. (NETAWAKA) , LOT 6 & W66
                                                                                                      S13 , T08 , R12E , ACRES 2.5 , BEG
  HOYT (O.T.) , LOTS 3 & 4 CENTRAL AVE &
                                                    LOT 7 BLK 14 SECTION 22 TOWNSHIP 05
                                                                                                      1209.2E SW/C SW/4 E336.07 N403.76
  ADJOIN VAC CENTRAL AVE & 1/2 ABAN RR
                                                                                            318.62
                                                                                                                                               58.27
                                         202.29
                                                                                                    JONES, ROBERT H & BEVERLY C
HORVATH, PAUL
                                                  SOLDIER
                                                                                                      Prop Addr: 235 166TH RD 66422
  Prop Addr: 206 HIGHLAND AVE 66440
                                                  ACKERET, JAMES (DECEASED)
                                                                                                      S24 , T08 , R12E , ACRES 4.5 , BEG 1209.2E NW/C NW/4 S480.15 E481.06
  HOYT (O.T.) , LOTS 22 & 24 HIGHLAND AVE
                                                    Prop Addr: JACKSON ST 66540
  SECTION 23 TOWNSHIP 09 RANGE 15E
                                                    SOLDIER (O.T.) , LOTS 15,16 & 17 BLK 2
                                                                                                                                              246.14
                                                    SECTION 09 TOWNSHIP 06 RANGE 13E
                                       1,268.56
                                                                                                    MULANAX, GARY D Prop Addr: 158TH RD 66418
KNEISLER, BELINDA & FULKERSON, JASON &
                                                  BOWMAN, BARBARA J
                                                                                                      S27 , T08 , R13E , ACRES 39.8 , E/2 NW/4
  Prop Addr: 105 E EIGHTH ST 66440
                                                    Prop Addr: 220 FRIEND ST 66540
                                                                                                      NE/4 & E/2 SW/4 NE/4 LESS RD ROW
                                                    JOHNSON'S ADDITION , LOTS 7 THRU 10 BLK
  S23 , T09 , R15E , ACRES 1.0 , LOTS 76 &
                                                                                                                                              112.19
                                                    1 SECTION 09 TOWNSHIP 06 RANGE 13E
  77 CENTRAL AVE & BEG NE/C LOT 77 E50
                                         229.41
                                                                                            404.40
                                                                                                    BANNER
LEWIS, GREGORY R
                                                  BURCH, JACK K; BEAMAN, CAROL L
  Prop Addr: 608 HIGHLAND AVE 66440
                                                                                                    EDWARDS, DENNIS J Prop Addr: M RD 66436
                                                    C/O KEATING, DAKOTA
                                                                                                      \mathtt{S01} , \mathtt{T07} , \mathtt{R14E} , \mathtt{ACRES} 4.8 , \mathtt{BEG} \mathtt{SW/C}
  HOYT (O.T.) , LOT 84 HIGHLAND AVE & BEG
                                                    Prop Addr: 221 THOMPSON ST 66540
                                                                                                      SW/4 N1597.16 TO POB N344 E633 S344 W633
  NW/C LOT 84 N37 E155 S37 W155 TO POB
                                                    SOLDIER (O.T.), S09, T06, R13E, LOTS 3
                                                    THRU 5 BLK 2 SECTION 09 TOWNSHIP 06
                                                                                                                                              191.62
                                         188.10
                                                                                            495.73 MOORE, CLIFFORD C C/O MOORE, TEDDY
LEWIS, GREGORY ROGER
                                                                                                      Prop Addr: 222ND RD 66436
                                                  KEATING, DAVID & PAULA
  Prop Addr: 606 HIGHLAND AVE 66440
                                                    Prop Addr: 233 THOMPSON ST 66540
  HOYT (O.T.) , LOTS 76,78,80 & 82
                                                                                                      S15 , T07 , R14E , ACRES 10.7 , BEG 259W
                                                    SOLDIER (O.T.) , LOTS 7 & 8 BLK 2
                                                                                                      NE/C NW/4 NE/4 W1065.5 S531.6 E974 NE550
  HIGHLAND AVE SECTION 23 TOWNSHIP 09
                                                    SECTION 09 TOWNSHIP 06 RANGE 13E
                                       1,194.27
                                                  349.21
SCHNACKER, TRACI R
                                                  KEATING, PAULA G & DAVID B
                                                                                                    CEDAR
  Prop Addr: 113 W FOURTH ST 66440
                                                    Prop Addr: THOMPSON ST 66540
                                                                                                    BOSTER, AMY M Prop Addr: 16660 R RD 66509
  MCKEAGE'S 2ND ADD. , LOT 33 SECTION 23
                                                    SOLDIER (O.T.), S09, T06, R13E, LOTS 6
                                       2,283.09
                                                                                                      BROME VALLEY SUBDIVISION , ACRES 4.8
  TOWNSHIP 09 RANGE 15E
                                                    BLK 2 SECTION 09 TOWNSHIP 06 RANGE 13E
                                                                                                      LOT 3 SECTION 14 TOWNSHIP 08 RANGE 15E
STEVENS, JANICE M; STEVENS, JOHN M;
                                                                                             45.57
                                                                                                                                              933.73
  Prop Addr: 402 ANNETTA AVE 66440
                                                  KEIFER, KURT G
  {\tt HOYT} (O.T.) , LOTS 76,77,78 & S12 LOT 75
                                                                                                    BRILL, LARRY E
                                                    Prop Addr: 327 FRIEND ST 66540
                                                                                                      Prop Addr: 17314 158TH RD 66440
  ANNETTA AVE SECTION 23 TOWNSHIP 09 RANGE
                                                    LOGAN & FRIEND'S ADD., S09, T06, R13E,
                                                                                                      S21, T08, R16E, ACRES 20.3, W/2 E/2 W/2
                                         281.25
                                                    N/2 LOT 3 BLK 3 LESS RD ROW SECTION 09
STEVENS, JANICE M & JOHN M
                                                                                                      SE/4 LESS RD ROW
                                                                                                                                              270.77
                                                                                            215.30
                                                                                                    COLLINS, CONNIE A
  Prop Addr: FOURTH ST 66440
                                                  MILLER, KENT S
                                                                                                      Prop Addr: 16345 W RD 66419
  HOYT (O.T.) , LOTS 71,72,73,74 & S13 LOT
                                                    Prop Addr: 601 SECOND ST 66540
                                                                                                      S21 , T08 , R16E , ACRES 79.4 , S/2 NE/4
  75 ANNETTA AVE SECTION 23 TOWNSHIP 09
                                                    JOHNSON'S ADDITION , LOTS 1 THRU 6 BLK 1
                                                                                                      LESS RD ROW
                                                                                                                                           1,746.53
                                         226.07
                                                    SECTION 09 TOWNSHIP 06 RANGE 13E
                                                                                           381.12
                                                                                                    DAVIDSON, DELBERT & RHONDA
THURMAN, LISA R E
                                                  MOORE, TEDDY L
  Prop Addr: 409 MCKEAGE AVE 66440
                                                                                                      Prop Addr: 15596 W RD 66440
                                                    Prop Addr: 318 FRIEND ST 66540
                                                                                                      S27, T08, R16E, ACRES 38.5, SW/4
  HOYT (O.T.) , N/2 LOTS 25,27,29,31,33 &
                                                    {\tt S09} , {\tt T06} , {\tt R13E} , {\tt BEG} NW INT FRIEND &
  35 FIFTH AVE SECTION 23 TOWNSHIP 09
                                                                                                      NW/4 LESS RD ROW
                                                                                                                                            1,389.45
                                                    MICKELL ST N183 E40 N150 W40 N100 W225
                                                                                                    DAVIDSON, DELBERT & RHONDA
                                         487.09
                                                                                                      Prop Addr: W RD 66440
TRAPHAGEN, EDWARD & MILDRED IRENE
                                                  SHOCKEY, WILLIAM C
                                                                                                      S27 , T08 , R16E , ACRES 19.0 , BEG NW/C
  Prop Addr: 202 ANNETTA AVE 66440
                                                    Prop Addr: 127 FRANCIS ST 66540
  S.B. LANDIS ADD., S23, T09, R15E, S/2
                                                                                                      SW/4 W330 E400 TO C/L S CEDAR CRK ALONG
                                                    FRANCIS' ADDITION , LOT 11 & E1.5 LOT 12
  LOTS 5 & 7 THIRD ST & LOT 6 & N/2 LOT 8
                                                                                                                                              217.92
                                                    BLK 6 SECTION 16 TOWNSHIP 06 RANGE 13E
                                                                                                    HURD, JAMES L; HURD, KATHERINE MAY; LE
                                          23.10
                                                                                            603.50
                                                                                                      Prop Addr: 18366 R4 RD 66509
MAYETTA
                                                  SHOCKEY, WILLIAM C
                                                                                                      S02 T08 R15E ACRES 4.9
HITTLE, RANDY LYLE
                                                    Prop Addr: SECOND ST 66540
                                                                                                      S/2 SE/4 E660 S330 W660 N330 TO POB LESS
  Prop Addr: 201 E JONES ST 66509
                                                    FRANCIS' ADDITION , W48.5 LOT 12 BLK 6
                                                                                                                                              392.91
  LUNGER'S ADDITION , LOTS 26 & 28 JONES
                                                    SECTION 16 TOWNSHIP 06 RANGE 13E
                                                                                            44.43
                                                                                                    KLOBNAK, RONALD J
  ST SECTION 22 TOWNSHIP 08 RANGE 15E
                                                  WATKINS, RICHARD D, SR & SHIRLEY
                                                                                                      Prop Addr: 14275 166TH RD 66509
                                         660.10
                                                    Prop Addr: 424 THIRD ST 66540
                                                                                                      S23 , T08 , R15E , ACRES 8.9 , BEG 989.86W NE/C NE/4 S876.62 E493.03
KUONE, CLARENCE E
                                                    LOGAN & FRIEND'S ADD. , LOTS 14,15 & 16
  Prop Addr: 207 N FIRST ST 66509
                                                    BLK 1 SECTION 09 TOWNSHIP 06 RANGE 13E
                                                                                                                                            1,148.68
  R. WHALEN'S ADD. , LOTS 3 & 5 FIRST ST
                                                                                             51.15 KLOBNAK, RONALD J
  SECTION 22 TOWNSHIP 08 RANGE 15E
                                         398.62 WILHELM, GERALD L; WILHELM, BRANDI
                                                                                                      Prop Addr: 166TH RD 66509
LUNDIN, JOHN R & PATSY S
                                                    Prop Addr: FIRST ST 66540
                                                                                                      S23 , T08 , R15E , ACRES 10.6 , BEG
  Prop Addr: 212 E JAMES ST 66509
                                                    SOLDIER (O.T.) , N36 S66 LOTS 1,2 & 3
                                                                                                      989.86W NE/C NE/4 S1316.07 W330.88
  LUNGER'S ADDITION , LOTS 17,19 & 21
                                                    BLK 4 SECTION 16 TOWNSHIP 06 RANGE 13E
                                                                                                                                               16.28
  JAMES ST SECTION 22 TOWNSHIP 08 RANGE
                                                                                             12.88
                                                                                                   KLOBNAK, RONALD J
                                         900.67
                                                                                                      Prop Addr: S RD 66509
                                                  WHITING
MILLER, WILLIAM B & WENDY
                                                  ARCHER, RICHARD & BARBARA
                                                                                                      S23 , T08 , R15E , ACRES 9.1 , BEG NE/C
  Prop Addr: 221 E CLARK ST 66509
                                                                                                      NE/4 W497.94 S875.41 E497.94 N874.19 TO
                                                    Prop Addr: 824 FIFTH ST 66552
  S22 , T08 , R15E , BEG 398N SE/C NE/4 W145.4 S87 E145.4 N87 TO POB LESS RD ROW
                                                    WHITING (O.T.) , ACRES 11.8 , BEG 300E
                                                                                                                                               14.57
                                                    NW/C BLK C S372 E165 S264 E680 N636 W84
                                                                                                    LEMKE, JASON P
                                         420.41
                                                                                          1,305.05
                                                                                                      Prop Addr: 15244 158TH RD 66509
MILLER, WILLIAM BATTAILLE & WENDY JO
                                                                                                      S19, T08, R16E, ACRES 6.12, S/2 SW/4
                                                  AYLESWORTH, JUNE A
  Prop Addr: 217 E CLARK ST 66509
                                                    Prop Addr: 505 SECOND ST 66552
                                                                                                      LESS BEG 619.3N SW/C SW/4 E348.48 N250
  S22 , T08 , R15E , BEG 398N & 145.3W
                                                                                                                                           1,228.48
                                                    WHITING (O.T.) , LOTS 17 & 18 BLK 28
  SE/C NE/4 W145.3 S174 E145.3 N174 TO POB
                                                    SECTION 27 TOWNSHIP 05 RANGE 16E
                                                                                                    MANSON, TIMOTHY L; CARLISLE, DANNA V
                                         538.98
                                                                                          1,210.19
                                                                                                      Prop Addr: 15288 154TH RD 66509
NELSON, CARL F JR; TR
                                                  BELLINGHAUSEN, DALE J
                                                                                                      \tt S30 , \tt T08 , \tt R16E , \tt ACRES 6.0 , \tt BEG 1320S
  Prop Addr: 218 E CLARK ST 66509
                                                    Prop Addr: 535 SEARLE ST 66552
                                                                                                      NW/C NW/4 S445.5 E660 N445.5 W660 TO PO
  SHUMWAY'S ADD. , LOT 3 CLARK ST SECTION
                                                    WHITING (O.T.) , ACRES 8.2 , BEG NE/C
                                                                                                                                            1,311.79
  22 TOWNSHIP 08 RANGE 15E
                                         291.90
                                                    BLK E W430 SW700 TO N LI OF FIFTH ST E
                                                                                                    MARTIN, KRIS E & MISTY L
NELSON, CARL F JR % NELSON, CAROL
  Prop Addr: 124 E MAIN ST 66509
                                                                                          1,229.13
                                                                                                      Prop Addr: 158TH RD 66440
                                                  HENSLEE, RON E & DEBBIE M
                                                                                                      S27 , T08 , R16E , ACRES 20.9 , E/2 NW/4 \,
  MAYETTA (O.T.) , LOT 29 & W.5 LOT 31
                                                                                                      NW/4 LESS RD ROW
                                                    Prop Addr: 212 SEARLE ST 66552
                                                                                                                                               36.50
  MAIN ST SECTION 22 TOWNSHIP 08 RANGE 15
                                                    WHITING (O.T.) , LOT 14 & S5 LOT 15 BLK
                                                                                                    MARTIN, KRIS E & MISTY L
                                       1,041.59
                                                    20 SECTION 27 TOWNSHIP 05 RANGE 16E
                                                                                                      Prop Addr: 15698 W RD 66440
NELSON, CARL F JR; TR
                                                                                          1,149.56
                                                                                                      S27 , T08 , R16E , ACRES 8.9 , SW/4 NW/4
  Prop Addr: 128 E MAIN ST 66509
                                                  HIGGINS, ALAN W; BRUINGTON, HAL & MARY
                                                                                                                                              119.85
                                                                                                      NW/4 LESS RD ROW
  MAYETTA (O.T.) , E29.5 LOT 31 MAIN ST
                                                    C/O DUNN, TINA Prop Addr: SEARLE ST 66552
                                                                                                    NELSON, CAROL J Prop Addr: 182ND RD 66509
  SECTION 22 TOWNSHIP 08 RANGE 15E
                                                    WHITING (O.T.) , E/2 LOTS 1 & 2 BLK 30
                                                                                                      S03 , T08 , R15E , ACRES 78.8 , E74.25
                                       1,441.45
                                                    SECTION 27 TOWNSHIP 05 RANGE 16E
                                                                                                      AC SW/4 LESS RD ROW
                                                                                                                                              307.05
NELSON, CAROL J
                                                  LUDLOW, PAUL & JAIME
                                                                                                    NELSON, CAROL J
  Prop Addr: 121 E MAIN ST 66509
                                                    Prop Addr: 415 WHITING ST 66552
                                                                                                      Prop Addr: ROCK ISLAND RD 66509
  MAYETTA (O.T.) , LOTS 24 & 26 MAIN ST SECTION 22 TOWNSHIP 08 RANGE 15E
                                                    WHITING (O.T.) , LOTS 6 THRU 9 BLK 4
                                                                                                      ROCK ISLAND PLACE, S26, T08, R15E, ACRES
                                         895.21
                                                    SECTION 27 TOWNSHIP 05 RANGE 16E
                                                                                                      0.53, N/2 LOT 7 SECTION 26 TOWNSHIP 08
SHARP, LAURA Prop Addr: 205 N FIRST ST 66509
                                                                                          1,194.21
                                                                                                                                               90.14
  R. WHALEN'S ADD. , LOT 1 FIRST ST &
                                                  MARTIN, EVA D C/O KLEPPIN, DOLLY R
  STRIP OF LAND ADJOINING LOTS 5,7,9 JONES
                                                                                                    NELSON, CAROL J
                                                    Prop Addr: 426 WHITING ST 66552
                                                                                                      Prop Addr: ROCK ISLAND RD 66509
                                         879.94
                                                    WHITING (O.T.) , LOTS 15 & 16 BLK 3
                                                                                                      ROCK ISLAND PLACE, S26, T08, R15E, ACRES
NETAWAKA
                                                    SECTION 27 TOWNSHIP 05 RANGE 16E
                                                                                                      0.2, N/2 LOT 7 SECTION 26 TOWNSHIP 08
BELL, ALVIN JR & SHIRLEY A
                                                                                          1,097.28
                                                                                                                                               21.68
  \% WILLITS, RICHARD & DENISE
                                                  OLBERDING, ROBERTA C
                                                                                                    POTTS, RICHARD WILL & ESTHER MARIE
  Prop Addr: 421 WHITE WAY ST 66516
                                                    Prop Addr: 325 SEARLE ST 66552
                                                                                                      Prop Addr: R4 RD 66509
  NETAWAKA (O.T.) , LOTS 6 & 7 BLK 3
                                                    WHITING (O.T.) , LOT 6 & N15 LOT 7 BLK 8
                                                                                                      S11 , T08 , R15E , ACRES 8.6 , BEG NW/C NE/4 S662.08 TO POB E1343.8 S282.83
  SECTION 22 TOWNSHIP 05 RANGE 15E
                                         538.86
                                                    SECTION 27 TOWNSHIP 05 RANGE 16E
D&S HOMES LLP
                                                                                            233.16
                                                                                                                                               29.64
  Prop Addr: 518 PARK ROW ST 66516
                                                  PROFFITT, TROY Prop Addr: SEARLE ST 66552
                                                                                                    PURDY, THEODORE J II & TINA K
  NETAWAKA (O.T.) , W85 LOTS 1 & 2 BLK 6
                                                    WHITING (O.T.) , LOT 8 BLK 19 SECTION 27
                                                                                                      Prop Addr: 16295 Q6 RD 66509
  SECTION 22 TOWNSHIP 05 RANGE 15E
                                         971.12
                                                    TOWNSHIP 05 RANGE 16E
                                                                                             20.05
                                                                                                      S22 , T08 , R15E , ACRES 2.8 , BEG 566.2N & 20W SE/C W/2 NE/4 N150 W820.35
EDWARDS, JEREMY L
                                                  SNAVELY, RICHARD A & MELITA A;
  Prop Addr: 415 CHURCH ST 66516
                                                    % PROFFITT, TROY & TONYA
                                                                                                                                              783.62
                                                    Prop Addr: 301 SECOND ST 66552
  RAILROAD ADD. (NETAWAKA) , LOTS 4,5 & N/2
                                                                                                    ROEDIGER, LESLIE W
  LOT 3 BLK 19 SECTION 22 TOWNSHIP 05
                                                    S27 , T05 , R16E , BEG 275W NE/C BLK R
                                                                                                      Prop Addr: 15823 R RD 66509
                                         581.59
                                                    W128 S225 E128 N225 TO POB
                                                                                            872.88
                                                                                                      S22 , T08 , R15E , BEG 280W & 50N SE/C
EDWARDS, LOREN & ROBYN
                                                  TRAXLER, RICHARD D & JENNIFER L
                                                                                                      SE/4 N480 SE550 SW47.1 W208.4 TO POB
  Prop Addr: 425 CHURCH ST 66516
```

Prop Addr: POMEROY ST 66552

WHITING (O.T.), S27, T05, R16E, ACRES

0.31, LOTS 10 & 11 BLK 11 SECTION 27

.95

RAILROAD ADD. (NETAWAKA) , LOTS 6 & 7 BLK

19 SECTION 22 TOWNSHIP 05 RANGE 15E

283.07

(continued to page 10)

```
THE HOLTON RECORDER, MONDAY, AUG. 7, 2017, PAGE 10
(CEDAR - continued from page 9)
                                                    MASSEY, TONI L Prop Addr: 10237 T4 RD 66440 MOORE, CLIFFORD C C/O MOORE, TEDDY
                                                                                                         Prop Addr: 516 E EIGHTH ST 66436
                                                      S31 , T09 , R16E , ACRES 31.9 , BEG 725W
SCOFIELD, DAVID L & CONNIE L
                                                      NE/C NW/4 W825 S660 W166 S660 E1363 N37
                                                                                                          \mathtt{S03} , \mathtt{T07} , \mathtt{R15E} , \mathtt{BEG} 109.5N NW/C LOT
  Prop Addr: 13543 190TH RD 66509
                                                                                            1,473.15
                                                                                                          39 MINNESOTA AVE NE890 TO C/L ABAN RR
  S03 , T08 , R15E , ACRES 16.7 , BEG NE/C
                                                    MCCLURG, MARJORIE A, JOHN MICHAEL,
                                                                                                                                                   19.82
  W530 S1348.7 E542 S1354.95 TO POB LESS
                                                                                                       MORRIS, BRETT S & KATRINA L
                                                      Prop Addr: Y RD 66512
                                        1,446.42
                                                      S35 , T09 , R16E , ACRES 36.3 , NE/4
                                                                                                          Prop Addr: R4 RD 66436
SMITH, STEVEN
                                                                                                          S23, T07, R15E, ACRES 51.85, NE/4 LESS
                                                      NE/4 LESS BEG S332 NE/C NW/4 S200 W660
  Prop Addr: 16455 166TH RD 66509
                                                                                                         BEG 251W NE/C NE/4 S33 SW483.21 S196.97
                                                                                              234.28
  S20, T08, R16E, ACRES 6.88, BEG 2121.06W
                                                    MCCOLLUM, MACKS W & ALICIA
  NE/C NE/4 S881.24 W349.02 N881.21
                                                     Prop Addr: 16670 98TH RD 66440
                                                                                                       MORRIS, BRETT S & KATRINA L
                                        1,601.86
                                                                                                         Prop Addr: 206TH RD 66436
                                                      S32 , T09 , R16E , ACRES 19.9 , BEG
SMITH, WALTER R & JULIE A
                                                                                                          \tt S26 , \tt T07 , \tt R15E , \tt ACRES 97.5 , \tt N/2 \tt NW/4
                                                      1014.84W SE/C NE/4 W338.28 N263.47 W248
  Prop Addr: 16325 R RD 66509
                                                                                                          & N/2 S/2 NW/4 LESS W660 OF N1320 & LES
                                                                                            1,355.14
  S22 , T08 , R15E , BEG 802N SE/C NE/4
                                                    NELSON, CARL F JR; TR
  N208.7 W208.7 S208.7 E208.7 TO POB LESS
                                                     Prop Addr: 14351 S RD 66509
                                                                                                        SEARLES, JOHN CHRISTOPHER
                                        1.544.69
                                                                                                         Prop Addr: 15168 222ND RD 66436
                                                      S35 , T08 , R15E , ACRES 78.3 , E/2 SE/4
STOVALL, SHANNON Prop Addr: 17975 W RD 66509
                                                                                                         S12, T07, R15E, ACRES 7.2, BEG SE/C
                                                      LESS BEG SW/C E/2 SE/4 E108 N300 W108
  S09 , T08 , R16E , \overline{ACRES} 7.5 , \overline{BEG} \overline{NE/C}
                                                                                                          SE/4 N432 W784.87 S432 E784.87 LESS ROW
  SE/4 NE/4 S264 W1320 N264 E1320 TO POB
                                                    NELSON, CARL F JR; TR
                                           248.89
                                                                                                        WRAY, MICHAEL L
                                                     Prop Addr: S RD 66509
THOMPSON, ADRIENNE & WILLIAM
                                                                                                          Prop Addr: 13606 222ND RD 66436
                                                      S36 , T08 , R15E , ACRES 78.2 , W/2 SW/4
  Prop Addr: 16360 Q6 RD 66509
                                                                                                          S11, T07, R15E, ACRES 12.54, BEG SW/C
                                                     LESS RD ROW
  S22 , T08 , R15E , ACRES 1.0 , BEG 1022N
                                                                                                         E418 N1318.04 W441.00 S1318.04 TO POB
                                                   NELSON, CAROL J
  & 20E SW/C SE/4 NE/4 E265.21 N164
                                                                                                                                                  864.81
                                                      Prop Addr: 126TH RD 66440
                                           233,23
                                                     S13, T09, R15E, ACRES 71.14, W/2 NE/4
LESS RD ROW LESS BEG AT NE/C OF W/2 OF
WATHEN, KERRY S JR & PAULA L
                                                                                                        GARFIELD
 Prop Addr: 13737 162ND RD 66509
                                                                                              346.77 ALFORD, BRADLEY SCOTT
  \tt S23 , \tt T08 , \tt R15E , \tt ACRES 11.5 , \tt BEG 628E
                                                                                                         Prop Addr: 19477 V6 RD 66419
  NW/C SW/4 S956 E552 N956 W552 TO POB
                                                    NEUNER, BENNY J
                                                                                                         S33 , T07 , R16E , ACRES 19.7 , BEG 660E & 1320N SW/C NE/4 S811.8 E1072.5 N791.8
                                        1,297.38
                                                      Prop Addr: 11014 T RD 66440
WHEELER, FREIDA G
                                                      \mathrm{S19} , \mathrm{T09} , \mathrm{R16E} , \mathrm{ACRES} 3.4 , \mathrm{BEG} \mathrm{SW/C}
                                                      SW/4 N325 E536 S325 W536 TO POB LESS RD
  Prop Addr: 16615 S RD 66509
                                                                                                       BAUMANN, TERRE R & TERRI L
  \mathrm{S}14 , \mathrm{T}08 , \mathrm{R}15\mathrm{E} , \mathrm{ACRES} 4.5 , \mathrm{S}/2 \mathrm{SE}/4
                                                                                                          Prop Addr: 19927 K-116 HWY 66436
  SE/4 SE/4 LESS RD ROW
                                           445.12 POORT, MARK A
                                                                                                         S12, T07, R16E, BEG 386W & 50S NE/C
NE/4 S100 W120 S16 W177 N116 E297 TO POB
WOHLER, CRAIG M
                                                      Prop Addr: 17435 126TH RD 66440
  Prop Addr: 15554 178TH RD 66509
                                                      S16 , T09 , R16E , ACRES 4.9 , BEG 45E
  S07, T08, R16E, ACRES 32.28, COMM W/C
                                                      NW/C NE/4 NE/4 E219 SE514 S120 W440 N60
                                                                                                        CRANE, MARJORIE % GLEN CUCHY
  E1307.87 TO POB N363.02 N995.49 E704.51
                                                                                            1,038.07
                                                                                                          Prop Addr: 19934 K-116 HWY 66436
                                        3,114.33
                                                    REECE, PHYLLIS KAY
                                                                                                          S01 , T07 , R16E , BEG 386W SE/C SE/4
WYATT, JAMES Prop Addr: 17175 S RD 66509
                                                      Prop Addr: 14655 U RD 66509
                                                                                                          W128 N150 E128 S150 TO POB LESS RD ROW
                                                     S31 , T08 , R16E , ACRES 8.5 , BEG SE/C NE/4 W660 NE478.46 E45 NE249.99 SE456.4
  S14 , T08 , R15E , ACRES 1.4 , BEG NE/C
                                                                                                                                                  561.95
  SE/4 W313.07 S208.71 E313.07 N208.17 TO
                                                                                                        EVERHART, MICHELLE B; EVERHART, GARY L
                                          338,80
                                                                                                          Prop Addr: 19920 X RD 66436
                                                    RIBELIN, BRYAN N
                                                                                                          S26 , T07 , R16E , ACRES 7.9 , BEG SW/C
DOUGLAS
                                                      Prop Addr: 13855 142ND RD 66509
BAILEY, JAMES M & TINA M
                                                                                                          SW/4 N882.6 E426 S882.6 W426 TO POB LESS
                                                      S02, T09, R15E, ACRES 66.64, E/2 NW/4
                                                                                                                                                  200.88
  Prop Addr: 15112 142ND RD 66509
                                                      LESS RD ROW & LESS BEG NE/C E/2 NW/4
                                                                                                        HARDS, VIVA MARIE & GARY
  \rm S36 , \rm T08 , \rm R15E , \rm ACRES 20.0 , \rm BEG \rm SE/C
                                                                                            1,645.14
  SE/4 N439.4 W683 N494.6 W644.5 S939.55
                                                                                                          Prop Addr: 19575 W RD 66419
                                                   RODMAN, DOROTHY H
                                                                                                          S33 , T07 , R16E , ACRES 7.1 , BEG 610N
                                        3,300.13
                                                     Prop Addr: 10473 U4 RD 66440
                                                                                                          SE/C NE/4 N710 W466.12 S710 E466.12 TO
COCHRAN, CLARENCE D
                                                      S29 , T09 , R16E , ACRES 5.6 , BEG
211.6S NE/C N23 AC OF S75 AC E/2 SW/4
  Prop Addr: 10762 T RD 66440
                                                                                                                                                  317.90
                                                                                                       MILLER, ROBERT D & LINDA J
  S30 , T09 , R16E , ACRES 2.4 , BEG 165S
                                                                                              577.43
                                                                                                         Prop Addr: 20569 U RD 66436
  NW/C S/2 NW/4 E660 S165 W660 N165 TO PO
                                                   ROGERS, JOYCE & JOHN; SACKRIDER, ROLAND
                                                                                                          S30 , T07 , R16E , ACRES 68.77, N/2
                                        1,376.05
                                                     Prop Addr: 9989 S RD 66440
                                                                                                          NE/4 LESS RD ROW
CUMMINGS SR, MARVIN H
                                                      S35 , T09 , R15E , ACRES 2.6 , BEG 1240N
                                                                                                        MONTGOMERY, CATHERINE A
  Prop Addr: 13027 134TH RD 66440
                                                      SE/C SE/4 W400 S250 W234.99 N343 E634.99
                                                                                                          Prop Addr: W RD 66436
  S10, T09, R15E, ACRES 3.41, BEG NE/C OF
                                                                                              820.07
                                                                                                          S15 , T07 , R16E , ACRES 79.2 , W/2 SW/4
  NW/4 W647 TO POB S25798 W637.62 N258.15
                                                    ROSEVELT, ROBERT W
                                                                                                          LESS RD ROW
                                                                                                                                                  578.37
                                        1.522.53
                                                      Prop Addr: US-75 HWY 66440
                                                                                                       SCHEID, RUSSELL
CUMMINGS, NICHOLAS & JACKIE
                                                      \mathtt{S14} , \mathtt{T09} , \mathtt{R15E} , \mathtt{ACRES} 8.2 , \mathtt{BEG}
                                                                                                          Prop Addr: 15682 190TH RD 66509
 Prop Addr: V RD 66512
                                                      1320.64S & 294E NW/C SW/4 E1120 N330.37
                                                                                                          S31 , T07 , R16E , ACRES 160.4 , SE/4
  \texttt{S02}^{-} , \texttt{T09} , \texttt{R16E} , \texttt{ACRES} 34.0 , \texttt{BEG} \texttt{SE/C}
                                                                                                28.11
                                                                                                          LESS RD ROW
                                                                                                                                                1,094.86
  SE/4 W373.3 N467.8 W241.1 N TO N LINE
                                                    SCHROEDER, LOYD D
                                                                                                        STEWART, RAGINA M
                                                                                                         Prop Addr: 17255 198TH RD 66436
                                                      Prop Addr: 11646 US-75 HWY 66440
DUGAN, DAVID L & CHERYL L
                                                                                                         S33 , T07 , R16E , ACRES 25.6 , BEG NW/C NE/4 S1320 E871.74 N989.8 W46 N330.2
                                                      \mathtt{S23} , \mathtt{T09} , \mathtt{R15E} , \mathtt{ACRES} 5.6 , \mathtt{BEG}
  Prop Addr: 9410 T4 RD 66440
                                                      1313.11S & 308.5E NW/C NW/4 N114.13
  \tt S31 , \tt T09 , \tt R16E , \tt ACRES 2.6 , \tt BEG 255E
                                                                                            2,515.85
                                                                                                                                                   325.08
  SW/C SE/4 N512.47 W255 S512.47 E255 TO
                                                   SCHWEIGEN, HARDIE M JR & JANICE S
                                                                                                        STEWART, RAGINA M
                                        2,835.60
                                                      Prop Addr: 10195 S RD 66440
                                                                                                          Prop Addr: 19727 V6 RD 66419
ENSLEY, KENT T & MICHELLE
                                                                                                          S33, T07, R16E, ACRES 21.7, BEG
819.82E NW/C NE/4 E906.76 S850.3 NW417.5
                                                     \tt S35 , \tt T09 , \tt R15E , \tt ACRES 5.3 , \tt BEG \tt NE/C
  Prop Addr: 10225 T4 RD 66440
                                                      NE/4 W316.8 S825 E316.8 N825 TO POB LESS
  S30 , T09 , R16E , ACRES 3.0 , BEG SE/C
                                                                                               362.78
  SW/4 N183 W155 SW627 S145 E782 TO POB
                                                                                                        STEWART, RAGINA M
                                                   SHAW, ROBERT JOHN
                                        1,739.62
                                                                                                         Prop Addr: K-16 HWY 66436
                                                      Prop Addr: 11090 P4 RD 66440
FILBERT, MELINDA JANE & AARON DAVID
                                                                                                          S33 , T07 , R16E , ACRES 1.9 , BEG 343.33N SE/C NW/4 NW485.87 TO CRK NE ON
                                                     NORTH TOPEKA BABY FARMS , ACRES 5.9 ,
  Prop Addr: 10927 US-75 HWY 66440
                                                      FARM 10D LESS RD ROW SECTION 21 TOWNSHIP
  S27 , T09 , R15E , ACRES 3.2 , BEG 490S
                                                                                                                                                   13.08
  & 81.7W NE/C NE/4 W351.3 N402.5 E311.8
                                                                                                        STEWART, RAGINA M
                                                    STREETER, BETTY
                                        1,130.88
                                                                                                         Prop Addr: 19599 V6 RD 66419
                                                      Prop Addr: 15601 142ND RD 66509
FUQUA, JACK M & BETTY J; TR
                                                                                                         S33 , T07 , R16E , ACRES 4.2 , BEG 1320S & 1315E NW/C NE/4 E417.5 N469.7 W417.5
                                                      \texttt{S06} , \texttt{T09} , \texttt{R16E} , \texttt{ACRES} 4.7 , \texttt{BEG} \texttt{NW/C}
  Prop Addr: 142ND RD 66509
                                                      NE/4 E485 S449.07 W485 N449.07 TO POB
  S02, T09, R15E, ACRES 4.98, COM NW/C
                                                                                                                                                  573.27
                                                                                              440.80
  NE/4 E964.03 BEG S29 SW353.62 SW391.05
                                           96.29 STUMBAUGH, ROBIN R & RALPH W IV
                                                                                                        GRANT
                                                    Prop Addr: 12658 S RD 66440
GRAY, STEVEN MELVILLE
                                                                                                       NICOL, MITCHELL D
  Prop Addr: 17399 126TH RD 66440
                                                      \mathtt{S12} , \mathtt{T09} , \mathtt{R15E} , \mathtt{ACRES} 14.6 , \mathtt{BEG} 290N
                                                                                                          Prop Addr: 22837 E RD 66540
                                                      SW/C SW/4 E648.4 N1020.44 W648 S1020 TO
  S16 , T09 , R16E , ACRES 5.4 , BEG 1980W
                                                                                                         S09, T07, R13E, ACRES 75.8, N/2 NE/4
                                                                                            1,774.08
  NE/C NE/4 E705 S410 NW710 N240 TO POB
                                                                                                                                                1,568.33
                                                                                                         LESS RD ROW
                                                   THOMASSON, MARY; BROWN, JON E C
                                          478.98
                                                                                                        NICOL, MITCHELL D
                                                      Prop Addr: 9915 T4 RD 66440
GREENWOOD, DELIA A & JACKSON, ANGELA M
                                                                                                          Prop Addr: 22631 E RD 66540
                                                      \tt S31 , \tt T09 , \tt R16E , \tt ACRES 4.8 , \tt BEG 432N
  Prop Addr: 14775 US-75 HWY 66509
                                                                                                         S09 , T07 , R13E , ACRES 78.7 , S/2 NE/4
                                                      SE/C NW/4 N408 W534 S408 E534 TO POB
  S34 , T08 , R15E , ACRES 4.2 , N/2 S/2
                                                                                                          LESS RD ROW
                                                                                                                                                  200.44
                                                                                            1,377.84
  NE/4 LESS W33 AC LESS RD ROW & LESS BEG
                                                                                                        OZOOKIE TRUST
                                                   WEDDLE, PAXTON
                                           502.05
                                                                                                         Prop Addr: 222ND RD 66540
                                                      Prop Addr: 14700 126TH RD 66440
GUDENKAUF, AMY & JARED; MEACHAM, DENNIS
                                                                                                          S09 , T07 , R13E , ACRES 156.9 , SW/4
                                                      \tt S12 , \tt T09 , \tt R15E , \tt ACRES 2.9 , \tt BEG \tt SE/C
  Prop Addr: X RD 66512
                                                                                                         LESS RD ROW
                                                                                                                                                  691.03
                                                      SW/4 W210 N623 E210 S623 TO POB LESS RD
  S26, T09, R16E, ACRES 10.9, S10.33 AC OF
                                                                                                      JEFFERSON
  N/2 W/2 SW/4 LYING EAST OF PUBLIC RD
                                            40.51 WHEELER, GARRY LEE & JOAN ELAINE
                                                                                                        CATTRELL, LINDA A
                                                      Prop Addr: 16257 105TH LN 66440
                                                                                                          Prop Addr: 8561 254TH RD 66416
GUFFEY, MARGARET L; TR % KEVIN GUFFEY
                                                      S29 , T09 , R16E , ACRES 10.1 , BEG NW/C
                                                                                                          S27, T06, R14E, ACRES 18.95, LOT 2
  Prop Addr: X RD 66512
                                                      N23 AC OF S75 AC E/2 SW/4 S759.9 E570
                                                                                                          CATTRELL ACRES SUB LESS RD ROW
                                                                                                                                                   840.55
  S35 , T09 , R16E , ACRES 311.8 , W/2
                                                                                                       CLEMENTS, BRUCE L & COLLEEN M
                                                                                            1,044.85
  LESS RD ROW LESS BEG 1960.89N SW/C SW/4
                                                                                                         Prop Addr: 270TH RD 66416
                                        2,240,79
                                                                                                          S11 , T06 , R14E , ACRES 79.4 , E/2 SW/4
                                                   FRANKLIN
HEIDEMAN, MARK J Prop Addr: 10477 Y RD 66512
                                                    ADCOCK, CHADWICK T & MARCIE L
                                                                                                         LESS RD ROW
                                                                                                                                                   227.05
  S26 , T09 , R16E , ACRES 4.8 , BEG SE/C
                                                                                                        CLEMENTS, BRUCE L & COLLEEN M
                                                      Prop Addr: 11710 234TH LN 66436
  NE/4 SE/4 W580.8 N375 E580.8 S375 TO PO
                                                                                                          Prop Addr: N RD 66436
                                                      DEER RUN SUBDIVISION , ACRES 3.4 , LOT 4
                                        1,008,79
                                                                                                          S12, T06, R14E, ACRES 153.2, NE/4 LESS
                                                      SECTION 05 TOWNSHIP 07 RANGE 15E
HILL, LOREN G
                                                                                                          RD ROW & LESS BEG 305W NE/C W1015 S280
  Prop Addr: 13314 134TH RD 66440
                                                                                            3,083.60
                                                                                                                                                  480.17
                                                    ALLEN, STEVE & ALETA
  {\tt S03} , {\tt T09} , {\tt R15E} , {\tt ACRES} 4.8 , {\tt BEG} {\tt 1996W}
                                                     Prop Addr: US-75 HWY 66436
                                                                                                        CLEMENTS, BRUCE L & COLLEEN M
  SE/C SE/4 N521.775 E417.42 S521.775
                                                                                                          Prop Addr: 25999 M4 RD 66416
                                                      \tt S21 , \tt T07 , \tt R15E , \tt ACRES \tt 19.1 , \tt BEG
                                           654.18
                                                                                                          S24 , T06 , R14E , ACRES 80.1 , E/2 NW/4
HOLTHAUS, STEVEN E & CONNIE S
                                                      63.5W NE/C SW/4 W1246.64 S700 E1233.35
                                                                                                          LESS RD ROW
                                                                                                                                                2,093.23
                                                                                                56.25
  Prop Addr: U RD 66509
                                                                                                       MCASEY, WILLIAM J
                                                    ALLEN, STEVEN D & ALETA K
  \tt S31 , \tt T08 , \tt R16E , \tt ACRES \tt 10.4 , \tt N/2 \tt NE/4
                                                                                                         Prop Addr: 8382 250TH RD 66416
                                                      Prop Addr: 20902 P RD 66436
  LESS RD ROW & LESS BEG NE/C NE/4 W311
                                                                                                          S27 , T06 , R14E , ACRES 3.7 , BEG SE/C
                                                      \tt S21 , \tt T07 , \tt R15E , \tt ACRES 9.9 , \tt BEG \tt NW/C
                                                                                                          NW/4 N260 W670.15 S260 E670.15 TO POB
                                                      SW/4 S350 TO POB E1325 S350 W1325 N350
HOLTHAUS, STEVEN E & CONNIE S
                                                                                                                                                1,628.21
                                                                                            2,154.33
  Prop Addr: U RD 66509
                                                                                                       MCWILLIAMS, JEANETTE E
  S31 , T08 , R16E , ACRES 58.4 , BEG NW/C
                                                    ALLEN, STEVEN D & ALETA K
                                                                                                         Prop Addr: 26747 K RD 66416
                                                      Prop Addr: P RD 66436
  NE/4 E1860 SW807.68 E669.83 S33.52
                                                                                                          \mathtt{S15} , \mathtt{T06} , \mathtt{R14E} , \mathtt{BEG} 1036.92N SW/C
                                                      S21 , T07 , R15E , ACRES 9.8 , BEG NW/C
                                        1,117.96
                                                                                                          NW/4 E284.26 N919.44 W284.26 S919.44 TO
HOLTHAUS, STEVEN E & CONNIE S
                                                      SW/4 E1325 S350 W1325 N350 TO POB LESS
                                                                                                44.17
  Prop Addr: U RD 66509
                                                                                                        TESSENDORF, MARY E
                                                    BICKFORD, MICHAEL F & MILLIE C
  S31 , T08 , R16E , ACRES 73.0 , S/2 NE/4
                                                                                                          Prop Addr: 28299 L RD 66416
  LESS RD ROW LESS BEG SE/C NE/4 2660
                                                      Prop Addr: 22250 P RD 66436
                                                                                                          S03, T06, R14E, ACRES 179.1, NE/4 LESS
                                                      S09 , T07 , R15E , ACRES 2.8 , BEG SW/C
                                        1,351.82
                                                                                                                                                2,044.65
HRENCHIR, EDWARD L
                                                      SW/4 N360 E348.7 S171.73 E27.33 S188.4
                                                                                                        TESSENDORF, MARY E
                                                                                            1,583.75
  Prop Addr: 10388 S RD 66440
                                                                                                          Prop Addr: 278TH RD 66416
  HRENCHIR 1ST ADD. , ACRES 10.0 , N/2 N/2
                                                    BROCKMAN, BARBARA A
                                                                                                          S04 , T06 , R14E , ACRES 158.3 , SW/4
                                                      Prop Addr: 23121 O RD 66436
  SW/4 AKA TRACT NO 6 SECTION 25 TOWNSHIP
                                                                                                          LESS RD ROW
                                                                                                                                                  985.72
                                                      {\tt S06} , {\tt T07} , {\tt R15E} , {\tt ACRES} 0.9 , {\tt BEG} 775N
                                          773.97
HRENCHIR, EDWARD L & HILDA T
                                                      SE/C E/2 SE/4 W210 N200 E210 S200 TO PO
                                                                                                       LIBERTY
  Prop Addr: 9779 S RD 66440
                                                                                           1,068.17
                                                                                                       CALKINS, LLOYD R
                                                   LADUSCH, LLOYD G
  S35, T09, R15E, ACRES 39.73, NE/4 SE/4
                                                                                                         Prop Addr: 27784 Q4 RD 66436
                                                      Prop Addr: 21469 S4 RD 66436
  LESS RD ROW
                                         888.60
                                                                                                          \tt S10 , \tt T06 , \tt R15E , \tt ACRES~4.7 , \tt BEG~33E
HUMES, CAROL J & DAVID E
                                                      \tt S13 , \tt T07 , \tt R15E , \tt ACRES 0.8 , \tt BEG 400N
                                                                                                          NW/C NE/4 S607 E274.36 N346.5 W57.81
  Prop Addr: 9695 T RD 66440
                                                      SE/C SW/4 W200 N200 E200 S200 TO POB
  S36 , T09 , R15E , ACRES 20.1 , N/2 S/2
                                                                                                       CLEMENTS, BRUCE L & COLLEEN M
                                        1,552.37 MARTIN, KYLE J
  N/2 SE/4 LESS RD ROW
                                                                                                          Prop Addr: 10674 278TH RD 66436
KNIGHT, VALERIE
                                                      Prop Addr: 15096 198TH RD 66509
                                                                                                          S06 , T06 , R15E , ACRES 200.8 , SW/4 &
  Prop Addr: 15668 SE INDIAN VALLEY LN 66440
                                                      S25 , T07 , R15E , ACRES 37.0 , SE/4
                                                                                                                                                1,153.39
                                                                                                          W/2 SE/4 LESS RD ROW
                                                      SE/4 LESS BEG NE/C SE/4 SE/4 W440 SE480
  \tt S30 , \tt T09 , \tt R16E , \tt ACRES 2.7 , \tt BEG 1289N
                                                                                                        HYATT, EVERETT L
  & 440E SW/C NE/4 N530 NW182 E70 SE250 TO
                                                                                            1,550.34
                                                                                                          Prop Addr: 12379 244TH LN 66436
                                           773.48 MONTGOMERY, NOEL R & MEGAN L
                                                                                                          \tt S33 , \tt T06 , \tt R15E , \tt BEG 1373.3N & 24.04W
                                                     Prop Addr: VERMONT AVE 66436
MASSEY, TONI L Prop Addr: T4 RD 66440
                                                                                                          SE/C NW/4 N367.72 W362.67 S367.63
  S30 , T09 , R16E , ACRES 6.4 , S330 OF
                                                      S10 , T07 , R15E , ACRES 8.3 , BEG 785S
  E1320 SW/4 LESS BEG SE/C SW/4 N183 W155
                                                      S ROW FIRST ST ON EXTENDED C/L NEW
```

30.05

(continued to page 11)

HOLTON RECORDER, MONDAY, AUG. 7, 2017, PAGE 11 LIBERTY - continued from page 10) SEYMOUR, SHIRLENE WASHINGTON Prop Addr: 9593 150TH RD 66509 BAILEY, KENNETH F & CYNTHIA LEA SPIKER, TERESA M % SCHEID, RUSSELL S35 , T08 , R14E , ACRES 2.0 , BEG NE/C Prop Addr: 11680 K RD 66418 Prop Addr: 24171 US-75 HWY 66436 NE/4 W290.42 S340.03 E275.59 N345.15 TO S22 , T09 , R14E , ACRES 79.8 , N/2 NW/4 $\tt S33$, $\tt T06$, $\tt R15E$, $\tt BEG$ NE/C SW/4 W217.8 LESS RD ROW S300 E217.8 N300 TO POB 1,443.53 STARKS, RICHARD L BAILEY, KENNETH F & CYNTHIA ZWONITZER PROPANE INC Prop Addr: 7593 124TH RD 66418 Prop Addr: 110TH RD 66509 Prop Addr: MEMORY LN 66436 S16, T09, R14E, ACRES 10.0, BEG S25, T09, R14E, ACRES 146.97, NE/4 LESS $\tt S33$, $\tt T06$, $\tt R15E$, $\tt ACRES$ 1.5 , $\tt BEG$ 3036.26W SE/C N/2 N/2 N649.63 SE460.11 RD ROW LESS BEG NE/C NE/4 S660 W660 N66 1702.82N & 492.58E SW/C E146.83 S445.01 393.14 395.45 THOMPSON, LAURA C & JIMMY S BAILEY, SAMUEL D Prop Addr: 17980 N RD 66509 Prop Addr: 9553 I RD 66539 S07 , T08 , R15E , ACRES 7.6 , W535 FT BAILEY, KENNETH F & CINDIE S31, T09, R14E, ACRES 11.77, BEG 3768S N/2 SW/4 NW/4 LESS RD ROW 1,580.72 NE/C NE/4 W TO C/L SOLDIER CRK SE ALONG Prop Addr: 9163 134TH RD 66509 WHITEMAN, STEPHEN G & LINDA S11 , T09 , R14E , ACRES 158.6, NW/4 Prop Addr: 15074 M RD 66509 BAWDEN, CLARA B; TR % GAY, JERRY LESS RD ROW 2,506.10 S25 , T08 , R14E , ACRES 38.3 , SW/4 Prop Addr: 4137 102ND RD 66418 BAILEY, KENNETH F & CINDIE 110.60 SW/4 LESS RD ROW S35 , T09 , R13E , ACRES 4.7 , BEG 291W Prop Addr: 134TH RD 66509 NE/C W/2 NW/4 W660 S330 E660 N330 TO PO NETAWAKA S11, T09, R14E, ACRES 78.16, N/2 NE/4 248.45 HERD, DARREL J LESS RD ROW Prop Addr: 31830 N RD 66550 BONE, RONALD L & LINDA M BAILEY, KENNETH F & CYNTHIA L S07 , T05 , R15E , ACRES 5.5 , BEG SW/C Prop Addr: 102ND RD 66509 Prop Addr: 126TH RD 66509 SW/4 E537.5 N462.81 WLY537.18 S446.7 TO S25, T09, R14E, ACRES 19.52, S/2 OF S/2 S12 , T09 , R14E , ACRES 77.6 , S/2 SW/4 719.47 OF W/2 OF SE/4 LESS RD ROW LESS RD ROW 226.94 PETERSEN, LONNIE R; KIDWELL, KIMBERLY K; COMMERCE BANK & TRUST % SCHNACKER, TRACI MELECHINSKY, GARY A & REBECCA A Prop Addr: 32481 R RD 66516 Prop Addr: 11590 E RD 66418 Prop Addr: N RD 66509 $\mathtt{S10}$, $\mathtt{T05}$, $\mathtt{R15E}$, \mathtt{ACRES} 1.2 , \mathtt{BEG} S22 , T09 , R13E , ACRES 4.8 , BEG NW/C S01 , T08 , R14E , ACRES 78.7 , S/2 SE/4581.96S NE/C NE/4 W280.66 SW81.87 S/2 NW/4 E435 S500.69 W435 N500.69 TO LESS RD ROW SCHUMANN, BRADLEY D & CHASTITY 1,105.71 JOHNSON, DIANE M Prop Addr: 29498 R RD 66516 Prop Addr: 14710 O RD 66509 POSCH, LARRY J Prop Addr: 10395 G RD 66418 $\mathtt{S26}$, $\mathtt{T05}$, $\mathtt{R15E}$, \mathtt{ACRES} 3.9 , \mathtt{BEG} S26 , T09 , R13E , ACRES 4.4 , BEG SE/CS32, T08, R15E, ACRES 4.8, BEG 445.32N 1674.35S NW/C SW/4 E397.7 S461.66 SW/C NW/4 N196.69 E1156.21 S196.87 319.81 SE/4 N1070.8 TO POB W420.37 SW59.93 2,220.43 NELSON, VICKI 365.99 REZAC, DAVID JOSEPH & DARLENE Prop Addr: 12440 142ND RD 66509 SOLDIER Prop Addr: 10135 J RD 66539 S33 , T08 , R15E , ACRES 3.6 , BEG BOTTOM, LLOYD; BOTTOM, TONY L 234.19E SW/C SE/4 N660 E234.19 S660 S32 , T09 , R14E , ACRES 5.3 , BEG Prop Addr: 280 246TH RD 66432 S25, T06, R12E, ACRES 4.12, BEG SW/C 1671.42N SE/C NE/4 W593.22 N367 E593.22 336.57 SW/4 E1516.23 TO POB N354.51 E509.87 ROGERS, VERNON & SUZETTE 757.96 158.32 Prop Addr: N RD 66509 SHERBECK, ALVIN HUGHES, GEORGE L & MARYANN E S06 , T09 , R15E , ACRES 32.2 , SW/4Prop Addr: 6600 94TH RD 66539 S32, T09, R14E, ACRES 11.23, E/2 SW/4 Prop Addr: A4 RD 66540 NW/4 LESS RD ROW 155.61 S01 , T06 , R12E , ACRES 5.9 , BEG 528W ROGERS, VERNON & SUZETTE LESS BEG AT SE/C OF E/2 W1208.34 SE/C NW/4 N660 W396 S660 E396 TO POB Prop Addr: N RD 66509 2,535.29 S06 , T09 , R15E , ACRES 74.8 , N/2 SW/4 STRAUS, TIM HUGHES, MARYANN Prop Addr: 286TH RD 66540 Prop Addr: 2830 102ND RD 66418 LESS RD ROW $\mathtt{S01}$, $\mathtt{T06}$, $\mathtt{R12E}$, \mathtt{ACRES} 26.4 , \mathtt{BEG} NE/C ROGERS, VERNON LEE & SUZETTE S28 , T09 , R13E , ACRES 2.7 , BEG SW/C NW/4 S903 W1320 N903 E1320 TO POB LESS Prop Addr: 12742 134TH RD 66440 SE/4 E371 N253 NW166.6 W253 S371 TO POB 311.45 S04 , T09 , R15E , ACRES 5.1 , BEG 290W 187.29 JONES, CRAIG DAVIS SE/C SE/4 W310 N730 E310 S730 TO POB Prop Addr: 27704 K-62 HWY 66540 2,549.46 WHITING S09 , T06 , R13E , ACRES 3.8 , BEG 132W ROGERS, VERNON LEE & SUZETTE BELLINGHAUSEN, DALE J NE/C NE/4 W264 S742.5 E264 NE742.5 TO Prop Addr: Q RD 66440 Prop Addr: W4 RD 66552 S04 , T09 , R15E , ACRES 33.5 , SE/4 S22 , T05 , R16E , ACRES 20.5 , BEG 740W MCASEY, WILLIAM J Prop Addr: G RD 66540 SE/4 LESS BEG 290W SE/C SE/4 W310 N730 S35 , T06 , R13E , ACRES 75.0 , E/2 SE/4 SE/C SW/4 W480 TO RR ROW NELY TO E LINE 104.91 111.08 LESS BEG N385 SE/C SE/4 W400 N326.7 E400 ROSS, JULIE N Prop Addr: 7405 174TH RD 66509 304.41 WINGENDER, JOANN % BARBARA PARKER S16 , T08 , R14E , ACRES 10.7 , E/2 W/2 NIEHUES, ERIC E & ASHLEY R Prop Addr: 31418 T RD 66516 Prop Addr: G RD 66540 NE/4 NE/4 LESS RD ROW S18 , T05 , R16E , ACRES 4.7 , BEG SCHIEVELBEIN, PATRICIA A $\tt S13$, $\tt T06$, $\tt R13E$, $\tt ACRES$ 75.8 , $\tt W/2$ $\tt SW/4$ 997.38 N OF SW/C W/2 SW/4 E341.49 LESS RD ROW Prop Addr: 11875 O RD 66509 222.31 S18 , T09 , R15E , ACRES 39.1 , SE/4 WINGENDER, PHILLIP J; TR 1,616.50 **ST CREEK** SE/4 LESS RD ROW Prop Addr: 30831 V RD 66552 CALL, SHANE A; KATHRENS, LARRY G & RAE D SECHRIST, BERT R $\tt S20$, $\tt T05$, $\tt R16E$, $\tt ACRES$ 158.8 , $\tt NE/4$ Prop Addr: 24804 W RD 66436 Prop Addr: 04 RD 66509 LESS RD ROW 1,554.97 S27 , T06 , R16E , BEG SW/C N/2 SW/4\$05 , \$108 , \$R15E , \$ACRES \$40.8 , \$NW/2\$WINGENDER, PHILLIP J; TR N164.66 E264.55 S164.66 W264.55 N25.62 12.21 SE/4 (1/12 INTEREST) Prop Addr: V RD 66552 364.74 SECHRIST, BERT R Prop Addr: H RD 66418 S20 , T05 , R16E , ACRES 78.1 , N/2 SE/4 MORRIS, BRETT S S01 , T08 , R13E , ACRES 77.7 , E/2 SE/42,172.11 Prop Addr: 24615 X RD 66436 (1/12 INTEREST IN U.S.A. TRUST LAND) S27 , T06 , R16E , ACRES 38.4 , SE/4 20.95 ML63T3 SE/4 LESS RD ROW 1,584.05

Real Estate - Friday, August 11, 2017 (Real Estate) at 6:00 pm Location: 301 North 3rd Street, Seneca, KS 66538 Personal Property - Saturday, August 12, 2017 at 9:30 am

Location: 1915 M Road Seneca, KS 66538 Directions: 2 Miles East on Hwy 36 and 3/4 Miles South on M Road from Seneca, KS

VEHICLES 2012 Ford 150XL 43,600 Miles, 3.7 Motor, Automatic,

Air, 126 inch wheel base 1991 Chrysler LHS 73.500 Miles, 3.5 Motor, Electric

Windows and Locks, Leather 1952 Ford F6 2 Ton Grain Truck - Flat Head Six - Runs

Nash Air Flyte - As is 1955 Nash Farina Ambassador Super - As is 5 - AMC/AMX Javelin - Parts 1979 Ford F150 - Parts Hudson Terraplair Approximately 1930

TRACTORS & CATERPILLAR D7 Caterpillar Cable - As is 1935 AC E - Runs 1929 AC U - Serial #U829

1952 AC WD 45 - WF - Runs AC CA with Belly Mower 1940 AC WC Grader - Good

Rubber, Serial #95652 AC WD 45 - NF With Loader. Serial #128622 - As is AC WA - NF - Parts

AC B - WF, Serial #8686

As is AC G with New Rubber Serial #G668 - Runs Twin MM City Serial #531059 - As is

Massey Harris 20 - As is AC WC - NF, Serial #53501 AC Steel Wheels

MACHINERY 7 x 16 Tilt Bed Tandem Axle

Trailer AC Rotor Baler AC 7 ft Mower - 80R 5 ft Shredder - Pull Type Side Delivery Rake on Steel AC 9 ft Disc AC 2 Row Planter JD Ground Driven Manure Spreader Portable Cement Mixer AC Single Plow AC 3 Bottom Plow 7 ft Blade

TOYS AC Roto Baler - In Box AC WC Tractor AC A Tractor - In Box AC G Tractor - In Box

2 - AC Belly Mowers - 5 ft Wheels AC WD 45 Tractor - In Box AC Cast Iron Tractor AC WC Tractor - In Box

2 - McCormick Deering Model M - In Box 5 - Truck Banks - In Boxes 1955 Chevy - In Box Big A Wrecker - In Box - Amoco Fuel Trucks - In Boxes

Cast Iron Single Cyl Engine IHC Titan Engine Mamoo Steam Engine SINGLE CYLINDER

ENGINES AND COLLECTIBLES 17 HP Big Blue Single

Cylinder Engine on Wheels 3 - Straton Single Cylinder Upright Economy 1.5 HP Single Cylinder - On Truck Stover 3 HP Single Cylinder - On Truck

2 - Galloway 5 HP Single Cylinder Monitor 1.25 HP Single Cylinder - Upright Fairbanks 6 HP Single Cylinder - On Truck RollR Single Cylinder Upright with Truck

Novo Single Cylinder Upright Cushman Single Cylinder Upright on Truck Int 1.5 HP - Upright Stover Single Cylinder Upright

2 - Fairbanks Morris 1.5 HP Single Cylinder - On Truck Emerson 1.5 HP Single Cylinder - On Truck 2 - Single Cylinder Maytag Washing Machine Motors Fairbanks Morris 1.5 HP Single Cylinder

Ideal 1.5 HP Single Cylinder JD 1.5 HP Single Cylinder -On Truck Fairbanks Morris 2 HP Single Cylinder - On Truck Stover 2.5 HP Single Cylinder On Truck Ottawa 1.5 HP Single Cylinder

 On Truck Sheldon 1.75 HP Single Cylinder - On Truck Witte 4 HP Single Cylinder On Truck 2 - Delco Power Plants Drag Saw with Witte 2 HP 2 - 20 inch Wooden Spoke

Homemade Model Steam Engine 19 - Model T Coils 2 - Maytag Rear Washers Platform Scales 2 - Wooden Whiskey Barrels Outboard Johnson Motor - Old Assortment of Old Carburetors



18 - Drip Oilers - Various Sizes 2 - Wooden Pulley Wheels

Stover 3 HP Single Cylinder -On Truck Sattley 5 HP Single Cylinder - On Truck Cushman 2 HP Single Cylinder Sattley 1.5 HP Single Cylinder Int Harvester 1.5 HP Single

Perkins 2.5 HP Single Cylinder Upright Chore Boy 1.75 HP Single Cylinder Delaval 2 HP Single Cylinder

New Way Motor Company 2 HP Single Cylinder - Upright 6 - No Name 2 HP Single Altha 2 HP Single Cylinder Waterloo Associated 2 HP Single Cylinder - On Truck Dempster 3 HP Single Cylinder - On Truck LeRoy 2 HP Single Cylinder

Rock Island 2.5 HP Single Cylinder Stover 3 HP Single Cylinder -On Truck Economy 1.75 HP Single Cylinder - On Truck Large Assortment of Parts and Pieces for these Single

Cylinder Engines Large Selection of AC News Magazines and Antique Power Magazines

HOUSEHOLD AND MISCELLANEOUS Dixon Zero Turn Mower

Inch Deck, 15.5 HP White 22 inch Push Mower Craftsman Snow Blower JD Garden Tractor Snow Blower High Speed Grinders Transit GE Refrigerator New Half Inch and Quarter Inch Socket Set

Side by Side Book Case Writing Desk with Mirror Dishes and Glassware 41 Inch Flat Screen TV Lazy Boy Recline Dresser with Mirror Full Size Bed Pedal Sewing Machine Blond Dresser with Mirror Old Picture Frames Whirlpool Washer and Dryei


 White Iron Bed 50 - Steel Post 60 Bu Hog Feeder 10 - Farrowing Crates Overhead Cain Hoist Frame 3 HP Chipper

AC Lantern - In Box **SELLER: Regis J. Becker Estate**

Wilhelm Auction Service

Dale Wilhelm 785-336-3627 or 785-294-8569 Danny Deters 785-336-1622

Kids' Coloring Activity



Brought to you by these Sponsors:

Sonic Drive-In Holton Family Dentistry Holton Family Health Center Holton Walmart

holtonrecorder.net

Reaching 22,800 Readers Each Week!

At Your Service

<u> Jim Childs Roofing</u>

Free Estimates 28 Years Experience Insured **Competitive Prices**

> **Home 364-2451 Cell 364-6101**

AAA MICK TREE SERVICE. Kansas Certified Arborist. Aerial equipped. Stump Removal. Insured. Free estimates. Holton, Kan., 785-383-6670.

TRIMMING TREE REMOVAL, aerial equipment, stump removal, free estimates, insured. Larrison Tree Service, 785-364-3743. Call anytime.

Special Notice

*ALCOHOL PROBLEM with family member or friend? Holton Al-ANON family group, Wednesdays, 7p.m., Evangel United Methodist Church, East door, go to Library, Rm.104.

*Hours at the JCMA New Hope Center Food Pantry, located at Fifth Street and Wisconsin Avenue in the Holton First Christian Church basement, are from 3 p.m. to 6 p.m. on Thursdays. For more information, call 362-7021.

DATE CHANGE: Next Delia Thrift Store, Breakfast and Delia Community Library open date will be Saturday, Aug.19 (no sale Aug.12).

NOTICE: The Holton Recorder is a local dealer for Superior Rubber Stamp and Seal Company of Wichita. Contact The Recorder for the following supplies: Pre-inked stamps, self-inking stamps, daters, markers, name tags, awards, wall signs, plaques. 364-3141, 109 W.4th St., holtonrecorder@ giantcomm.net

*The Heart of Jackson Humane Society shelter is located at 414 E. Eighth St. in Holton and is open from 1 p.m. to 4 p.m. Monday through Saturday and at other times by appointment. For more information, call 364-5156.

Lost & Found

FOUND: Pointer puppy, 5-to-6-months-old, chocolate, male, at 800 block Pennsylvania, Holton. Call Banner Creek Animal Hospital, 364-4560.

Pets

Use the patented Happy Jack FleaBacon to control fleas in the home without toxic chemicals or expensive exterminators. At Tractor Supply (Fleabacon. com)

Wanted

The Heart of Jackson Humane Society is seeking donations of several items for continued operations, as well as more volunteers to walk dogs at the shelter. For more information, call the shelter at 364-5156 or stop by the shelter at 414 E. Eighth St. in Holton.

Employment

FULL-TIME OFFICE ASSISTANT: Apply in person, Advanced Chiropractic Services, 123 Dakota Ave./ Holton, Monday/Wednesday/ Friday, 8am-4pm.

LOOKING TO EMPLOY someone to care for a woman with alzheimer's in my home Monday through Friday, 8a.m.-5/6p.m. \$10-\$14 per hour range depending on work (ie housework, laundry, cooking, cleaning). Please call for more information on the mildlevel of personal care needed, (785)741-0744.

McElroy's, Inc. is currently seeking a Service/Project Plumber for work in the Manhattan, Topeka, and Lawrence areas. This position installs, repairs, and maintains plumbing systems, equipment, fixtures and piping. Knowledge in plumbing systems, code compliance, and excellent communication skills required. Pay commensurate with experience. Applicants are encouraged to apply in person at 3310 SW Topeka Blvd., Topeka, Kansas between 8am-4pm Monday-Friday or call 785-267-9046.

KPA Classified Ads

Farm Equipment GOT LAND? Our Hunters will Pay Top \$\$\$ To hunt your land. Call for a Free info packet & Quote. 1-866-309-1507 www.BaseCampLeasing.com

For Sale

40' Grade A Steel Cargo Containers \$1650.00 in KC. \$1950.00 in Solomon Ks. 20s' 45s' 48s & 53s' also available Call 785 655 9430 or go online to Chuckhenry.com for pricing, availability & Freight estimates.

Help Wanted/Truck Driver

Convoy Systems is hiring Class A drivers to run from Kansas City to the west coast. Home Weekly! Great Benefits! www.convoysystems.com Call Tina ext. 301 or Lori ext. 303 Benefits! 1-800-926-6869.

Misc.

DONATE YOUR CAR Receive maximum value CHARITY. of write off for your taxes. Running or not! All conditions accepted. Free pickup. Call for details. 844-268-9386

LIVING WITH KNEE OR BACK

PAIN? Medicare recipients may qualify to receive a pain relieving brace at little or no cost. Call now! 855-796-7301

Diagnosed with Mesothelioma or Asbestos Lung Cancer? If so, you and your family may be entitled to a substantial financial award. We can help you get cash quick! Call 24/7: 855-510-4274

OXYGEN - Anytime. Anywhere. No tanks to refill. No deliveries. The All-New Inogen One G4 is only 2.8 pounds! FAA approved! FREE info kit: 844-359-3973

Employment

NEK-CAP, Inc. is looking for quality staff to work in their Head Start centers. The following positions are now available: Assistant Teacher in Holton; Program Support Coordinator in Hiawatha Horton; Child/Family Advocate in Pottawatomie County. Numerous benefits. descriptions/application can be seen on the web at www.

VINTAGE PARK is now hiring for: Wellness Director (LPN), CMA and CNA's. Apply in person at 410 Juniper Dr./

Lawn & Garden

BULK 100% Decorative river rock. 785-851-0053.

Garage Sales

DON'T MISS this 2-family garage sale! Thursday-Friday, Aug.10-11, 7am-4pm, 212 Kansas Ave./Holton. 4-piece twin bedroom set, king/queen bed frame, full/queen grey tufted headboard, "new" in the box Island Chandelier, toys, jewelry, oscillating heater, (2) Briny Sleeve Cultivators for lawn tractor 60"&32", elliptical machine, "new" in the box Epson printer, home decor, some funky vintage stuff, small animal feeders, PLUS live ducklings/female rabbits, tomatoes, baked goods and much more!

NEW MINI-MARKET open on Wednesdays (last Mini-market Aug.9). Food/crafts/baked goods/fresh eggs/garage sale! Come check us out between 10am and 1pm at Beck-Bookman Library! Something for all ages!

Rental Property

1-BEDROOM DOWNSTAIRS APARTMENT in Holton: Available now! Close to swimming pool. 785-364-6325.

1-BEDROOM APARTMENT/ Holton. Available Sept. 1st. No smokers/pets. \$390/rent. (785)935-2390.

1 - B E D R O O M Furnished, APARTMENT: deposit required, no pets. 785-364-4676/785-408-3261

APARTMENT-FOR-RENT: Very large 2-bedroom apartment close to Square. No pets. Call 785-305-1614.

DUPLEX-FOR-RENT in Mayetta: 2-bedrooms, 1-bathroom, no garage. \$550/ month, \$550/deposit. Stove/ refrigerator, ready August. If interested, call 785-966-2217.

FOR-RENT: Shop/storage building, 3,200-sq.ft., business district, Mayetta. 785-845-4397, text/leave message.

MOBILE HOME FOR RENT located in Holton with 3-bedrooms/2-bathrooms, washer/dryer hookups, all kitchen appliances included. If interested, please call Dave at 785-410-8442.

KPA Classified Ads

SAVE YOUR HOME! Are you paying your MORTGAGE? a Loan Modification? Is YOUR HOME! behind the bank threatening foreclosure? CALL Homeowner's Relief Line now for Help! 855-401-4513

Updating your bathroom does not have to be expensive or take weeks to complete. BathWraps makes it easy. Call 855-324-2317 today for a free in home consultation.

SWITCH TO DIRECTV. From \$50/ Month, includes FREE Genie HD/ DVR & 3 months HBO, SHOWTIME, CINEMAX, STARZ. Get a \$50 Gift Card. Call 888-683-1682 (Mon-Fri 8am-9pm CT)

FAST Internet! HughesNet Satellite Internet. High-Speed. Available Anywhere! Speeds to 25 mbps. Starting at \$49.99/mo. Call for Limited Time Price! 877-578-8005 (Mon-Fri 8am-8pm CT)

YOUR MEDICARE SUPPLEMENT! FREE QUOTES from top providers. Excellent coverage. Call for a no obligation quote to see how much you can save! 855-587-1299

VIAGRA and CIALIS USERS! There's a cheaper alternative than high drugstore prices! 50 Pills SPECIAL \$99.00 FREE Shipping! 100% guaranteed. CALL NOW! 855-850-3904

Employment



<u>CNA</u> - Full Time

Competitive wages and benefit package. Apply in person.

Medicalodges Jackson County 1121 W. 7th St., Holton, KS 66436 **EOE**

Rental Property

Southview apartments of Holton 2 & 3 BR Available. **Please call Donna (785) 364-5074.**

PRIME OFFICE SPACE forrent: 102 W.5th St./Holton. Contact 364-3302. Available Aug.1.

UPSTAIRS APARTMENT: \$350/month plus deposit. 785-260-1923

Residential Property

1 & 1/2-STORY HOUSE in Soldier with 3 city lots. Fixup for a home or to make a profit, \$9,000, (785)806-1810.

FOR-SALE: 2-bedroom, 2-bathroom house, attached garage plus detached garage, well-maintained home. 102 Karen Dr./Holton. 364-4558 or 364-6273.

USA TRUST PROPERTY FOR-SALE: Now accepting bids for individual trust located at northwest corner of 142nd/K Road. Approximately 73-acres including house or 63-acres without house. Approximately 20-acres tillable balanced pasture on blacktop. 3-bedroom, 1.5-bathroom house, 2-car attached garage, workshop in garage, full basement, 2,400-sq. approximately ft. Completely remodeled in 1997, new heat/air, updated wiring. By appointment only: 785-506-5446.

Automobiles

FOR-SALE: 1994 Dodge B250 custom van. 318 engine, automatic transmission, electric windows/locks/mirrors. Front/ rear AC and heat. 3rd-seat folds into a bed. Has navigation and Sirius-XM Radio. The van was bought new and has been in the familyeversince.144,000-miles. PRICE REDUCED TO \$5,000. Russell Hawley, 785-866-2113 or 936-777-0281.

Livestock

FOR-SALE: Yearling open Angus heifers, calfhooded. 785-608-1222.

Employment



This position is responsible for nanaging the day-to-day operations and services of the Environmental Services Department (maintenance, housekeeping, laundry and

ENVIRONMENTAL

SERVICES DIRECTOR

grounds). To ensure departmental operations are performed in accordance with current federal, state and local standards, guidelines and regulations, community policies and procedures, and as may be directed by the Executive Director. Advances the value that the resident comes first. The employee values the community as the residents' home and works to create attributes of home and models person-centered care. Associates or Bachelor's degree desired as well as 2-4 years management experience. Building Maintenance experience required. Should possess special knowledge of state and federal regulations pertaining to licensed nursing and/or assisted living facilities as well as OSHA standards.

Please apply at: http://topekapresbyterianmanor.org

RN

We are currently accepting

applications for a FT & PT

6 a.m.-2:30 p.m., PT 2-10:30 p.m.

& PT 10 p.m.-6:30 a.m. RN

\$1,000 Sign-on Bonus

for New RN/LPN Positions

Applicants must be available to

work every-other weekend and

some holidays. Applicants must

have good work history and be

able to pass criminal background

check and a drug screen.

We offer great benefits and a

wonderful working environment!

Come join our team today!

Topeka Presbyterian Manor

www.topekapresbyterianmanor.org

CMA

Full-time on days, 6 a.m.-2:30 p.m.

& evenings 2 p.m.-10:30 p.m.

in Healthcare.

\$500 SIGN-ON BONUS

CNA

Full-time on Days 6 a.m.-2:30 p.m.

& evenings 2 p.m.-10:30 p.m.

& part-time on all shifts

\$500 SIGN-ON BONUS

Applicants must be able to work

every-other weekend and some

holidays, have good work history

and be able to pass a criminal

background check and a drug

screen. We offer great benefits and

a wonderful working environment.

Come join our team today!

Please apply at:

http://topekapresbyterianmanor.org

Presbyterian Manors

of Mid-America

The way you want to live[™]

Topeka Presbyterian Manor

RN Case Manager

We are currently accepting

applications for a full-time

RN Case Manager.

\$1,000 SIGN-ON BONUS

Would be responsible for

supervising Medicard Part A and

facilitating managed care

programs. Prefer at least 2 years

experience in a hospital or

long-term care community

w/experience in rehabilitative and

restorative nursing practices and

Medicare procedures.

We offer great benefits and a

wonderful working environment!

Come join our team today!

Topeka Presbyterian Manor

www.topekapresbyterianmanor.org

Presbyterian Manors

of Mid-America

The way you want to live™

Topeka Presbyterian Manor

Presbyterian Manors

of Mid-America

The way you want to live $^{\text{\scriptsize TM}}$

Employment

Employment



Employment Opportunities!

We are currently accepting applications and have the following positions available:

*Harvest Members *De-Boning Members *Processing Members

*Production Line-1st & 2nd Shifts *Receptionist/Translator

• No experience necessary – on-the-job training included!

- Pay range \$14.00 \$15.00!
- Monthly bonus potential!
- · Full benefits including health insurance, paid vacation, 401(k), profit sharing

If you are used to hard work, and want stable employment with a company that focuses on safety, teamwork, and values their employees, we are looking for you!

For a listing of available jobs, or to apply online, visit our website: jobs.johnsonville.com. Don't like computers? See us in person - 619 E. 4th Street, Holton, KS 66436.

We value the diversity of our workforce and we embrace the principles of Equal Opportunity Employment. M/F/Vet/Disability Banner Creek values the service veterans and their family members have given to our country. We support the hiring of returning service members and military spouses.

POSITION ANNOUNCEMENT

SOIL CONSERVATION TECHNICIAN: Position involves work outdoors visiting landowners, traversing uneven terrain, evaluating conservation best management practices, designing practices, overseeing construction, checkout, and more.

QUALIFICATIONS: High school diploma or GED. Requirements: background in conservation or agriculture (Two year degree with agriculture classes would substitute for background in conservation or agriculture), ability to communicate effectively and work well with people, valid Kansas state driver's license, and pass a security background investigation, as required by the U.S. Dept. of Agriculture.

To obtain information on the application process contact Jackson County Conservation District, 307 Montana Ave., Holton, KS 66436, 785-364-3329, ext. 136 thru August 31, 2017. Salary \$33,686 plus benefits. EOE

Full-time-LICENSED PRACTICAL NURSE (LPN) - VALLEY FALLS CLINIC

DESCRIPTION: The Licensed Practical Nurse collects data and provides patient care under the direction of a Registered Nurse as defined by the Kansas Nurse Practice Act and the policies and procedures of SFHC. The LPN reports to the Clinic Manager or designee. **QUALIFICATIONS:** Technical School KSBN KS LPN Licensure. Must obtain CPR/BLS certification within 90 days of hire date. Basic Computer Skills.

ST. FRANCIS HEALTH CENTER CLINICS. TOPEKA. KS PRIMARY LOCATION: KS-Topeka DEPARTMENT: SFT PSO-Clinic Valley Falls SCHEDULE: Full-time • SHIFT: Day Shift Visit: http://www.stfrancistopeka.org/ to apply online or send email to the clinic manager at amy.d.mosher@sclhs.net

HELP WANTED: TIRE TECH POSITION

Full-time Tire Tech, 44 hours per week. Competitive hourly wage & weekly overtime. Health, life & disability insurance benefits. Experience in passenger & truck tires preferred. Must be able to pass DOT physical. Apply in person at:

Dillon Tire

2000 Skyway Hwy. 59, Atchison, KS 66002

NOW HIRING:

CMA - 6 a.m.-6 p.m.

Health, Dental, Vision, & Life Benefits 401k. ETO Contact: Jane • 785-945-3832 • Valley Mental Health www.midwest-health.com/careers Drug-Free Workplace/EOE

No Trespassing

Inc., Joseph B. Nick, Harold Knouft, and Joyce DeVader.

Crossword Answers



TRESPASSING WITHOUT permission. Notice is hereby given by the undersigned residents of Jackson County that hunting, fishing, trapping, or shooting, or trespassing day or night is positively forbidden on all land owned, or rented or occupied by us, or on roads adjacent to lands at any time of the year, licenses or no licenses. April 1, 2017-2018. Phil and Colene Gutierrez, Roger Ackeret, Jay Gilliland, BFD





The hour-long Jackson County 4-H Fair parade last Wednesday featured a variety of entries. In the photo at left, Ray Foster (at left) served as the grand marshal of the parade and was accompanied on the parade route by his son, Scott (at right). In the photo at right, members of the Straight Arrows 4-H Club decorated their float with corn and highlighted the many benefits of 4-H, including life skills.

Jackson County Sheriff's Office files reports on accidents, arrests

Note: The following reports have been filed in recent days by the Jackson County Sheriff's Office.

Accidents

The Jackson County Sheriff's Office has reported the following accident:

* At 10:40 a.m. on July 27, Dinah Moulden, 59, was traveling west on Kansas Highway 16 near U Road when her vehicle left the road to the north and struck a fence and entered

Moulden's 2003 Ford sustained damage to its front bumper, hood and front right and left sides that was listed at more than \$1,000. It was towed from the scene.

Arrests

The Jackson County Sheriff's Office has reported the following arrests:

* On July 20, David Bevan, 39, Topeka, was arrested on a criminal warrant on a charge of failure to appear.

* On July 20, a 17-year-old female from Horton was arrested on charges of possession of hallucinogenic drugs, possession of a stimulant and possession of illegal drug paraphernalia.

*On July 20, Matthew Clagett, 35, Emmett, was arrested on a traffic warrant on a charge of failure to appear.

On July 20, Darrin Johnson, 47, Denison, was arrested on a fish and game warrant from another jurisdiction.

* On July 21, Kem Foster, 38, Lawrence, was arrested on a charge of driving while sus-

* On July 21, Danny Adams, 27, Denison, was arrested on charges of possession of a stimulant, possession of marijuana,

possession of illegal drug paraphernalia, driving while suspended and having no liability

Three days later, Adams was arrested on a criminal warrant

on a probation violation charge. * On July 22, Gregory Panico, 37, Fort Worth, Texas, was arrested on a charge of driving under the influence.

* On July 23, Jerry Smith, 52, Whiting, was arrested on a charge of criminal trespass.

On July 24, Rodney Pursley, 58, Topeka, was arrested on a criminal warrant on a charge of failure to appear.

* On July 24, Patricia Jones,

29, Omaha, Neb., was arrested on a warrant.

* On July 24, Ryan Fiedler, 33, Topeka, was arrested on a criminal warrant on a probation violation charge.

* On July 24, Harlee Borders,

18, Denison, was arrested on a charge of domestic battery.

* On July 25, Nicole Thompson, 26, Holton, was arrested on a criminal warrant on a charge of failure to appear.

* On July 25, Alexa Cox, 20, Topeka, was arrested on a criminal warrant on a probation violation charge.

* On July 25, Stephen Albright, 33, Mayetta, was arrested on charges of driving under the influence and having no liability insurance.

* On July 26, Kevin Kelley, 39, Savannah, Mo., was arrested on a traffic warrant on a charge of failure to appear.

* On July 28, William Kester, 53, Topeka, was arrested on a charge of driving while suspended.

* On July 28, Douglas Keehn, 53, Havensville, was arrested on a charge of driving under the influence.

* On July 31, Jesse Coan, 27, Hoyt, was arrested on charges of driving under the influence of alcohol and/or drugs, transporting an open container, refusing an alcohol test and having no liability insurance.

On Aug. 1, Coan was arrested on a traffic warrant from the Kickapoo tribe on a charge of failure to appear.

* On Aug. 1, Forest VanVleck, 44, Lucedale, Miss., was arrested on a criminal warrant on a charge of contempt of

* On Aug. 1, Joshua Sutton, 31, St. Joseph, Mo., was arrested on a criminal warrant on a charge of failure to appear.

* On Aug. 1, Stephanie Galicia, 36, Topeka, was arrested on a traffic warrant on a charge of failure to appear.

On Aug. 1, Christopher port.

Barnshaw, 24, Topeka, was arrested on a criminal warrant on a charge of failure to appear.

* On Aug. 2, a 16-year-old male from Holton was arrested on a charge of aggravated as-

* On Aug. 2, Tyler Dell, 33, Lenexa, was arrested on a limited action warrant on a charge of failure to appear.

Holton police file report

The Holton Police Department reported the following arrest in recent days:

■ Katherine Carpenter, 58, Topeka, was arrested July 25 on charges of pedestrian under the influence and filing a false re-

LAWN CARE

Crabgrass prevention planning starts now

By David Hallauer Meadowlark Extension District Agent Crops & Soils, Horticulture

Isn't great when even just a little rain really greens up the lawn? Especially after a period of hot, drv weath-Only then do you

take a closer look and realize it isn't a nice fine bladed turf grass,

but an infestation of crabgrass! Welcome to August!

If crabgrass is what you've got, control is likely what you are after, and by far the best way to keep it at bay is by maintaining a good, thick lawn. Crab-

grass is an annual, meaning it must come up from seed each year. Seed needs light to germinate. That means that if a lawn is thick enough that sunlight does not reach the soil, crabgrass will not germinate.

Sounds easy, right? Not in Kansas! Temperatures favor cool season grasses in spring and fall, but are definitely favorable to warm season grasses like crabgrass in summer. Because our lawns are typically stressed in summer – or even dormant we have to take alternative methods into consideration. One of those is application of a crabgrass preventer in the spring.

Crabgrass preventers don't actually prevent germination completely, but they do kill the seed as it germinates. That means that most products do not have any effect on crabgrass that has already come up. Too late with an application of the crabgrass

preventer, and all of a sudden you can get a mess (like the one you are facing now) on your

Fortunately, we also have herbicides that will kill crabgrass after it has emerged. They include products like Ortho Weed-B-Gon Max + Crabgrass Control, Bayer All-in-One Lawn Weed and Crabgrass Killer and Fertilome Weed Out with Crabgrass Killer, all of which contain the active ingredient quinclorac (the crabgrass herbicide) plus other active ingredients for control of broadleaf weeds.

Quinclorac is an excellent crabgrass killer that controls not only crabgrass but also has activity on foxtails and certain broadleaves like bindweed, black medic and clover. If by chance you are bagging the lawn and using the mulch, remember, composting does not break down quinclorac and it can do great harm to garden plants as well.

As temperatures decline in August, cool season turfs respond and start to green up, giving crabgrass some competition – and maybe even making crabgrass a non-issue in a good stand of turf by September. The first frost will actually take it out completely.

Even so, now is the time to start thinking about prevention for next season. Multiple season long preventative type products are available that can give excellent control. Remember the value of a good, thick turfgrass stand?

September and November are the two most important cool season turf fertilization windows. Start planning your "crabgrass competitor" fertility program with a soil test

Note: As with any herbicide, always read and follow label directions. Mention of products does not imply endorsement. Results may



on the lawn near the original front door to the school built in 1930-31. The monument was a gift from the HHS Class of 1933, according to the plaque on the monument, and includes the bell from the old Campbell College that was formerly located at the site from 1880 to 1913. The college building also served as HHS until it was razed to make room for the new high school to be built. Limestone blocks from the Campbell College building were reused to build the retaining wall in front of what is now Holton Middle School and may have also been used for this monument. **Photo by David Powls**



- Holton Recorder Office (inside and out)
- 7-Eleven Holton
- (inside store) · C & D's Food Mart -
- Whiting (inside store) • Casey's - Highway location, Holton
- Dillons Topeka (800 NW 25th St., inside)

(inside store)

- Downtown Casey's -
- **Holton** (inside store)
- Holton 66 (inside store) • Holton Dollar General
- (inside store)
- **Hoyt** (newsstand outside at Calderwood's Grocery)

- Hoyt Dollar General (inside store)
- Indian Country (inside store) • Mayetta (newsstand outside
- at Whistle Stop Cafe)
- Nation Station Convenience Store - Mayetta (newsstand outside)
- Petro Deli Topeka (inside store)
- Prairie Band One Stop -Mayetta (inside store)
- **Soldier Grill** (inside store) • Tractor Supply - Holton
- (newsstand outside) Walmart - Holton (inside store)
- Your Place or Mine Holton (inside store)

The Quality You Want AGRICULTURE | EQUESTRIAN | GARAGE | COMMERCIAL

With a Price That Fits Your Budget

Whether you're in the market for a storage building, horse barn or farm shop, Morton Buildings can construct a building that meets your needs without breaking your budget.

Eight offices serving Kansas 800-447-7436 mortonbuildings.com




©2012 Morton Buildings, Inc. Morton Buildings is a registered trademark of Morton Buildings, Inc. All rights reserved. A listing of GC licenses available at mortonbuildings.com/licenses.aspx. REF CODE 043.

800-447-7436 • mortonbuildings.com

MENTAL HEALTH MATTERS

Presented by

Kanza Mental Health & Guidance Center



A WEIGHTY MATTER

LCP, CEO

Stress is unhealthy for mind and body. When we experience stress or trauma, our bodies release a hormone called "cortisol." Normally, levels of this "stress hormone" are highest in the morning and decrease as the day goes on. However, those who experience chronic stress and/or have a history of trauma have smaller declines in their cortisol levels. This abnormal pattern of cortisol depletion, called a "flatter diurnal cortisol slope," has been linked to the progression of cancer, hardening of the arteries, and other diseases. Researchers have also found that a flatter diurnal cortisol slope among expectant mothers is associated with an increased risk of giving birth to lower birth weight babies. This finding should prompt stressed pregnant women to seek counseling.

P.S. If maternal cortisol levels become abnormally high, they can reduce

blood flow to the fetus and deprive it of much-needed oxygen and nutrients. Stress is unhealthy during pregnancy and places the baby at risk for a low birth weight. Beyond pregnancy, stress can mount due to the increased demands of having a newborn baby. Staying healthy and coping with everyday stress is more important than ever during this time. Maintain your good health and quality of life by working with one of our experienced therapists. We are here to help and can also address issues resulting from grief and depression.

OFFERING HOPE FOR A HEALTHIER TOMORROW. KANZA Mental Health & Guidance Center 713 Idaho Avenue, Holton, KS 66436 • (785) 364-4536 • www.kanzamhgc.org

Public Notice

(First published in The Holton Recorder, Holton, Kan., on Monday, Aug. 7, 2017.)

IN THE DISTRICT COURT OF JACKSON COUNTY PROBATE DIVISION

In the Matter of the Estate of Scott D. Ellis

CERNED:

Case No. 2017-PR-25

NOTICE OF HEARING THE STATE OF KANSAS

TO ALL PERSONS CON-

You are notified that a Petition has been filed in this Court by Todd M. Ellis, sole heir of Scott Darren Ellis, deceased, requesting that Descent be determined for the following described real estate in Jackson County, Kan-

A one-half undivided interest, as tenant in common, with Todd M. Ellis, of the real estate described as: Lots 15 and 16, in Block 51, in the first Addition to the City of St. Marys, Pottawatomie Coun-Kansas, also described as Lots 15 and 16, in Block 51, in the first Addition to the

Townsite of St. Marys, Pottawatomie County, KS

together with all personal property and other Kansas real estate owned by the decedent at the time of death, and that all such real estate and personal property be assigned pursuant to the rules of intestate distribution.

You are required to file your written defenses to the Petition on or before August 29, 2017, at 8:30 a.m., in this Court, in the city of County, Holton, Jackson Kansas, at which time and place the cause will be

heard. Should you fail to file your written defenses, judgment and decree will be entered in due course upon the Petition.

> Todd M. Ellis, Petitioner

Robert S. Redler #20270 Attorney for Petitioner Law Offices of Robert S. Redler PO Box 26, 511 W. Bertrand St. Marys, KS 66536 Tel: 785-437-3250 Fax: 785-437-3518

ML62t3



Kathy Williams is the new pastor at Holton First United Methodist Church. Williams previously served as an associate pastor at First United Methodist Church in Law-Photo by Ali Holcomb

Williams...

Continued from Page 1

"It was always so difficult for me when I worked with them because I wanted them to know this faith that I have that helps you to be able to see things so much differently. I wanted them to know that they and their children were loved and that this disability didn't change anything about this God who loves them.

Williams said she began to realize her desire to help people feel healed and restored.

She went on to St. Paul School of Theology in Kansas City, Mo. for seminary and graduated with a masters in divinity.

Williams said that the bishop and members of the cabinet of the Great Plains Annual Conference, which includes Kansas and Nebraska, determine pastoral appointments.

"It's a prayerful process, and they just try to match our gifts with the mission of a church,'

This isn't the first time Williams has been to Holton. She interviewed for a school psychology position at Holton schools several years ago.

"I interviewed here for my first school psychology job," she

said. "I was offered the job, but I didn't accept it because Emporia had already offered me a position.

Holton is the smallest community that Williams and her husband, Earl, have lived in. The couple has two children, Christopher, 25; and Alexandria, 20.

"It's different from Lawrence, but it's been wonderful," she said. "The transition has been great. Everyone has been warm and friendly. This is the first time we've lived in a neighborhood where we know our neigh-

In her first month at the church, Williams said she's been impressed with the congregation's desire to help others.

"There's a great sense of generosity here and the realization that there are people in our community who don't have some essential needs," she said. "I would like to even deepen our church's relationship with the schools. They've been hit so hard with budget cuts.

The church is located at 1401 West Fourth St. Adults and children's Sunday School classes are held each week at 9 a.m. followed by the worship service at

Purple Heart...

Continued from Page 1 137th Infantry Regiment, 35th

Infantry Division. Two days before Christmas 1940, it was reported, he was mustered into the U.S. Army as a private first class in Holton, and he and his company were sent to Camp Joseph T. Robinson in Little Rock, Ark., for a year's training. He was wrapping up that training when Japanese forces bombed Pearl Harbor on Dec. 7, 1941.

'We were just fresh out of real hard training," Mzhickteno said. "That's when they shipped us out to California."

Mzhickteno's first stop in California was at the Presidio in San Francisco, where he and others were put on guard duty because it was suspected that the Japanese would attack that city next. He and other members of his company would later be shipped down to Los Angeles for more training and guard

After that, Mzhickteno was sent to Camp Rucker in Alabama for more training, then to Camp Butner in North Carolina for even more training.

"That was a little bit different, because we were getting ready to be shipped out to Europe," he said of all the extra training.

Mzhickteno then headed to New York for a few days before he would be shipped overseas,

Fatality accident

Morse said the vehicle aponto the west side of the roadits wheels.

Upon arrival, deputies found the only occupant and driver deceased. The name of the driver had not been released by press time. The cause of the accident remains under investigation.

Get the word out

the word out about club, church and family activities - visit The Recorder office at 109 W. Fourth St. in Holton; mail to The Holton Recorder, P.O. Box 311, Holton, KS 66436; or sent an e-mail holtonrecorder@

and he experienced a significant amount of disappointment while there. First, he said, he wanted to see the Empire State Building, but was let down by the fact that much of that building was shrouded by

The ond big disappointment while came he was on the troop ship heading out of New York harbor toward Europe. His desire was to go up onto the ship's deck to see the Statue of Liberty, he said, but he was not allowed.

"I wanted so bad to see it," he said.

Mzhickteno LeRoy "Mickey" Mzhickteno and several hundred fellow soldiers spent 10 days on that troop ship crossing the Atlantic Ocean before they landed in Liverpool, England, a city he said he didn't have time to explore before he and his unit were taken by convoy to Omaha Beach in France. They landed there about a month after D-Day, but there were still reminders of the great battle that had

taken place there. "There were some sunken boats," he said. "All the fighting was gone from the beach, but you could still see evidence of how brutal it was.'

Even with that battle over, he said, he still had second thoughts about going into France.

"I remember thinking, we didn't know what we were getting into," he said. "I should

have stayed at home.' Mzhickteno and his fellow

soldiers saw some intense battle during the late summer of 1944 in the hedgerows of France, where he said he nearly got hit by a German mortar shell. This particular shell, he said, was

supposed to have exploded on impact, but didn't. "One

> them hit right in front of me. I was by myself. And it didn't explode. It would blew have me to kingdom come,' he said. "I remember thinking, oh, thank you, whoever it was that put that shell together."

Not long after that. however, his luck

his "Indian tobacco" out. Sometime during the fall of 1944, Mzhickteno was in action somewhere in France, chasing the retreating German army when one of the Germans' artillery shells exploded nearby, and shrapnel hit him in the lower part of his back.

"That shell exploded pretty close to me," he said. "I didn't know how close, but I could hear it coming. They don't make too much noise.'

Even with the shrapnel in his back, Mzhickteno said he didn't feel too much pain — just an urge to get out of the area before the Germans started shelling again. All alone, he walked "maybe three or four hundred yards" to the nearest aid station for treatment, but for some reason, he was refused.

enough," he said.

He did, however, get treated in a number of hospitals in France and then England before he was sent back to fight in the Battle of the Bulge, where he said he saw six planeloads of casualties coming back from the first day of fighting.

Now a sergeant, Mzhickteno was returned to his own unit and put in charge of replacement troops of "all ages" who were difficult to control. These troops, he said, were more interested in confiscating the food and wine in a village they captured than in pursuing the German Army.

Mzhickteno knew better than to just blow off the retreating Germans.

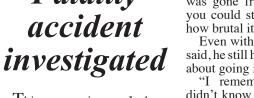
"Don't ever underestimate those Germans," he recalled thinking at the time. "They were smart cookies. They had more time, more equipment, and they'd have whipped us so easily that it wouldn't have been funny.'

According to a news article printed in The Holton Recorder in the spring of 1945, he was praised for his commitment to the cause in the dying days of the war.

'Sgt. Mzhickteno, a National Guard man, is a squad leader in the Light Machine Gun section, and has been since the trying days in the St. Lo campaign," it was reported. "Sgt. Mzhickteno is a very cool leader in the thick of the fight and he's a natural born leader."

Mzhickteno was discharged on Oct. 20, 1945, returning to northeastern Kansas and moving to Lawrence, working at FMC for more than 40 years. He moved back to the Potawatomi reservation in his later years.

On Sunday, Dec. 13, 2009, LeRoy "Mickey" Mzhickteno died at his home near Mayetta. He was buried in the tribe's "The case wasn't severe Danceground Cemetery.



This morning, Jackson County Sheriff Tim Morse reported that the Jackson County Sheriff's Office was investigating a traffic fatality accident that occurred shortly before 6 a.m. approximately half mile north of Kansas Highway 16 on M Road, three miles west of Holton.

peared to have been traveling northbound when it crossed way, rolled and landed back on

about activities!

Let us help you get giantcomm.net



(785) 914-5096 aker Rd Topeka, KS 66604

ish AUTHORIZED RETAILER

1020 SW Wan serving jackson county

Important Terms and Conditions:

Qualification: Advertised price requires credit qualification and eAutoPay. Upfront activation and/or receiver upgrade fees may apply based on credit qualification. Offer ends 10/18/17. 2-year commitment: Early termination fee of \$20/mor. remaining applies if you cancel early. Included in 2-year price guarantee at \$49.99 advertised price: America's Top 120 programming package, local channels, HD service fees, and equipment for 11 V. Included in 2-year price guarantee for additional cost: Programming package upgrades (\$59.99 for A1720+, \$59.99 f

1101 W. Business 36 Hwy

Royal Valley...

Continued from Page 1

For the new school term, the district's assessed valuation has been set at \$31,858,524, up \$607,956 from last year's \$31,250,568. For the 2015-16 year, the district's valuation was \$30.100.043.

The total local taxes levied for the coming year are proposed at \$1,369,637, compared to \$1,413,269 last school year.

The district is paying off \$2,340,000 in lease purchase principal, which is down from last year's \$2,695,000.

The board approved a motion to publish the proposed budget, and it appears on page 7 of this issue of The Holton Recorder. A hearing for the budget has

also been set for 7:30 p.m. on Monday, Aug. 21, at the district office in Mayetta.

In other business during the special meeting, the board:

* Agreed to award core graduation credits for approved technical education courses at Washburn Tech.

* Agreed to elect Advance Insurance through Blue Cross Blue Shield of Kansas as the district's insurance provider for short term disability insurance, accidental death and dismemberment insurance, term life and term life insurance and voluntary life insurance.

Agreed to hire Bailey Schultz as an early childhood

special education para, Trent Oliva as the elementary PE teacher and head baseball coach, Esther Cumpton as the RVMS assistant volleyball coach and Shannon Akin as the vocal music accompanist.

* Approved new board appointments, including Sherri Schulte as board clerk, Tammy Ruddy as board treasurer and Katie Petesch as the authorized food service representative and the representative for school nu-

Adjourned the meeting at 7:45 p.m. Board members Pat Tuck, Jeff Stithem and Ann Kelly were absent from the meeting.

Past due tax...

Continued from Page 1

Those who pay their past due tax bill now will also pay a 10 percent interest penalty on the amount due, plus a publishing fee of \$16, it was reported. The interest penalty amount due will increase a little each day that the tax bill goes unpaid.

As property owners pay their back taxes and penalty fees, their names will be removed from the delinquent tax list.

Taxpayers with questions about their tax bills should call the treasurer's office at 364-



Letter Carriers, Teachers & Union Workers may be eligible for a similar benefit.

- 1 Call Beltone at 1-800-410-5094 for a complimentary hearing screening.
- 2 Present your Service Benefit Plan Member ID card when you arrive.
- 3 If you need hearing aids, your unused hearing aid benefit will be applied.

872 S. 291 Hwy.

9548 Antioch

146 S. Limit Ave.

- In addition to Beltone Hearing Aids, many extra features are included: · Three-year product warranty, with three-year Loss & Damage coverage
- · Three-year supply of batteries (48 cells per aid per year)

Plus, you can enjoy the BelCare™ aftercare plan for ongoing care and service at over 1,500 locations nationwide.

Call Beltone at 1-800-410-5094

6937 Tomahawk Rd.

to schedule your complimentary hearing screening, today! www.MidwestBeltone.com

2824 N. Belt Hwy 400 S.W. Ward Rd. 3109 W. 6th St. 1516C E. 23rd St. 182 S. Ellsworth 628 Merchant St. Ste. 3 2919 S. W. Wanamaker Ste. K. Federal and State workers and retirees may qualify for hearing aids for no out-of-pocket cost. Insurance pays the cost of 2 Beltone Ally 3 hearing instruments. Most Federal and State employees are eligible. You may qualify even if you have non-federal insurance coverage. All candidates must have a FREE Hearing Screening from a Beltone HCP and bring their insuinformation to verify eligibility.

127 S. Buchanan St

